
DODGE'S GEOGRAPHY UTAH

WIDTSOE PETERSON



Rand McNally & Co.



DODGE'S GEOGRAPHY OF UTAH

By

JOHN A. WIDTSOE

President of the Agricultural College of Utah

and

WILLIAM PETERSON

Professor of Geology, the Agricultural College of Utah

Part I

UTAH AS A WHOLE

Part II

THE GROWTH AND DEVELOPMENT OF CITIES

Part III

STATISTICS AND AIDS TO TEACHERS



CHICAGO NEW YORK LONDON
RAND, McNALLY & COMPANY

Dodge's Geographical Series

By RICHARD ELWOOD DODGE

Professor of Geography, Teachers College, Columbia University, New York City

Dodge's Two-Book Series of Geography

DODGE'S ELEMENTARY GEOGRAPHY . \$.65

Special Method: Causal Relations treated by induction. Reasoning from consequences to causes.

PART I-HOME GEOGRAPHY

Central Thought: The relation of the individual pupil to all parts of his country, showing the interdependence of people commercially and industrially.

PART II—WORLD RELATIONS AND THE CONTINENTS

Central Thought: The relation of the individual pupil to the world as a whole, showing the interdependence of nations commercially and industrially, and placing special emphasis on the lives and occupations of the people.

DODGE'S ADVANCED GEOGRAPHY . . .

Special Method: Causal Relations treated by deduction. Reasoning from causes to consequences.

PART I-THE PRINCIPLES OF GEOGRAPHY

Central Thought: The dependence of life and industry on physical environment.

PART II—COMPARATIVE GEOGRAPHY OF THE CONTINENTS

Central Thought: Commerce and industry as well as political divisions the outgrowth of physical conditions, the reasons therefor, and comparisons of these and other points in the various countries.

Dodge's Geography by Grades

PART 1-HOME GEOGRAPHY

Central Thought: The relation of the individual pupil to all parts of his country, showing the interdependence of people commercially and industrially.

PART II-WORLD RELATIONS

Central Thought: The relation of the individual pupil to the world as a whole, showing the interdependence of nations commercially and industrially

Book Two. ELEMENTS OF CONTINENTAL GEOGRAPHY \$.50

Special emphasis on the lives and occupations of people. Special Method Books One and Two: Causal Relations treated by induction. Reasoning from consequences to causes.

Book Three. PRINCIPLES OF GEOGRAPHY AND NORTH AMERICA \$.75

Central Thought: The dependence of life and industry on physical environment.

Book Four. COMPARATIVE GEOGRAPHY OF THE CONTINENTS... \$.70

Central Thought: Commerce and industry as well as political divisions the outgrowth of physical conditions, the reasons therefor, and comparisons of these and other points in the various countries. Special Method Books Three and Four: Causal Relations treated by deduction Reasoning from causes to consequences.

GENERAL CRITICS FOR BOTH SERIES

7. PAUL GOODE. Assistant Professor of Geography, the University of Chicago, and ELLEN C. SEMPLE, author of "American History and Its Geographic Conditions," Louisville, Ky.

SPECIAL CRITICS FOR THE ELEMENTARY GEOGRAPHY AND BOOKS I. AND II. BY GRADES

AMY SCHUSSLER, Principal of Speyer School, Teachers College, New York, and ANNA F. STONE, Principal of Grammar School No. 10, Binghamton, N. Y.

SPECIAL CRITICS FOR THE ADVANCED GEOGRAPHY AND BOOKS III. AND IV. BY GRADES

ELIZABETH SMITH, Department of Geography, the Chicago Normal School, and CAROLINE W. HOTCHKISS, Seventh Grade, Horace Mann School, Teachers College, New York.

Copyright, 1908 By Rand, McNally & Co.

Two Copies Received
DEC 26 1908
Oppyright Entry
CLASS
CLASS
CASE
CLASS
C

The Rand - McLally Press Chicago

THE INTRODUCTION

OME Geography is usually the first work to be taken up in any study of geography because beginning students need to know first the geography of the locality in which they live, in which they are most interested, and with which they are most familiar from personal experience. The results gained from a study of the region they can see gives them the ability to understand remote regions that can only be pictured or described to them. Because our own home locality is of most interest to us is also a reason why we need to know it better than we need to know any other region of the world. Hence at some time during the school course it is most valuable to make a careful study of the state or group of states in which we live that we may have a better understanding of the geography about us than we can get from the necessarily brief accounts given in a text-book of geography.

In a text-book of geography we study the relation of one state or group of states to the whole country of which our home region is a part, and our commercial relations to the world as a whole. It follows that in such a treatment the characteristics that distinguish our own home regions must largely be lost to sight in the consideration of the great features that distinguish the country as a whole.

In a special text-book devoted to one state or group of states we can learn more about our own region, its important surface features, its climate, the occupations of its people, its products, its local commerce, its history, its chief cities, and many other features of great interest to us. Hence we need to make a special study of our home locality after we have studied the larger region of which it is an important part. A local geography is not only valuable for study in school that we may know well the region about us, but it is valuable also as a reference volume to which we can refer for facts about our own state in our homes whenever in our reading or conversation some question arises concerning our own state which needs to be answered at once.

In this text-book the surface features, the climate, the soil and other natural resources which determine the occupations of the people are studied first because they are the large features which determine the distribution and success of industries. One of the great lessons the student learns in geography is Man's absolute dependence upon Nature for his existence. In this state, as in other regions, topography and climate pointed out the path of development that communities must follow in order to make sure their existence within its borders. In the pages that follow, the student finds traced the fundamental conditions that have moulded the life of the state. After these come the historical events that are landmarks in its growth, and then the study of the industrial and commercial features is taken up. To these, which explain the reasons for the development and growth of the larger cities, and which show us why our own region is important to the country as a whole, careful attention has been given.

Certain facts like the distribution and character of educational institutions, the distribution of congressional districts, and the form of government in the region are included, because our knowledge of our own locality would be incomplete without them. These fittingly illustrate the political unity that binds together the interests of all the individuals who form the body-politic which we call the state.

That this book may prove especially valuable as a reference work which may properly be made a part of the family library for constant consultation on many points, carefully prepared diagrams, tables of statistics, and references to further reading have been included.

THE TABLE OF CONTENTS

The Introduction	PAGE
PART I. UTAH	AS A WHOLE
Size and Location 7 Surface 7 Geology 12 Soils 13 Drainage 13 Great Salt Lake 15 Climate 16 Plants and Animals 17 History 18 Industrial Growth 19 Irrigation 19	Agriculture 20 Horticulture 22 Live Stock 22 Minerals and Mining 24 Manufactures 27 Transportation and Trade 28 Government 29 State Institutions 30 Education 30 Population 32
PART II. THE GROWTH AND DEVE Distribution of Cities and Towns	Cities and Towns of the Cache Valley Region
Statistics of the State of Utah by Counties, Federal Census, 1900, State Estimates, 1900	Value of Agricultural Products, Federal Census, 1900, State Bureau of Statistics, 1907

PAGE

A LIST OF THE MAPS AND DIAGRAMS

PAGE

A Political Map of Utah	The Production of Sugar Beets per Square Mile, State Report of 1905
and St. George	The Growth of Manufacturing Industries Shown by the Value of Products in Millions of Dollars. The Leading Educational Institutions of Utah. The Population in Tens of Thousands and Density of Population per Square Mile at Each Federal Census
servations, 1908	The State of Birth of the Native-born Population and the Percentage of Persons from Each Specified State Living in Utah, Census of 1900 32 The Proportion of Foreign-born Population of Each
Occupation, Census of 1900	Leading Country, Census of 1900
A LIST OF THE	ILLUSTRATIONS
A View of Great Salt Lake	Scene at a Copper Mine in Bingham Canyon 26
A View of the Great Natural Bridge in San Juan	A Portland Cement Factory in Weber Canyon 26
County	A Sampling Mine in Bingham Canyon 26
Timpanogos Peak, Wasatch Mountains	A Smelter at Bingham Junction
Glaciated Area in the Uintas	Salt Piles, Great Salt Lake
The Great Organ Rock, Southwest of Bluff 12	Woolen Mills at Provo
Conglomerate near Echo	A Sugar-beet Crusher, Provo 28
Rim of the Buckskin Mountains	The Railroad Cut-off Across Great Salt Lake 28
Bridal Veil Falls, Provo Canyon	View of a Railroad on its Way Through Weber
Grand River and La Sal Mountains 13 A View of Weber River near Peterson, Morgan	Canyon
A Scene on Green River	View of the Agricultural College, Logan 30 The State University, Salt Lake City 30
Lake Lucie a Glacial Lake in Logan County 14	The Latter-Day Saints University at Salt Lake
The Pavilion at Saltair, Great Salt Lake 15	City
On the Shore of Utah Lake	The City and County Building, Salt Lake City . 35
Bear River Canyon	The Temple and Tabernacle, Salt Lake City . 35
A Peach Orchard in Emery County 20	A General View of the Silver King Works at
A Field of Sugar Beets, Lehi 20	Park City
A View of the Arid Farming District at Nephi 22	Washington Avenue, Ogden
A Lucern Field in an Arid District 22	Scene in the Lake Shore Region, near Willard 37
Thinning Beets on a Utah Valley Farm 22	Looking Down into Logan
A Fruit Orchard in Davis County 23	A Street Scene in Provo
A Flock of Sheep on the Range 24	Beet Sugar Factory at Lehi
Cattle Grazing in the Utah Valley 24 Coal Mines and Coke Ovens, Castlegate 25	A View of Eureka
Continued and Conce Oreno, Charlegate 23	custoffice, the majerie carefully or title title



A VIEW OF ROCK CANYON NEAR PROVO.

THE GEOGRAPHY OF UTAH

By John A. Widtsoe, President, and William Peterson, Projessor of Geology, the Agricultural College of Utah.

I. UTAH AS A WHOLE

Size and Location. The state of Utah, lying in the heart of the plateau section, has an area larger than that of New York and Maine, and very nearly as great as that of Pennsylvania and Virginia combined. The original area when Utah was set apart as a territory, September 9, 1850, was much larger. (Fig. 4.) It was "bounded on the west by the state of California; on the north by the territory of Oregon; on the east by the summit of the Rocky Mountains; and on the south by the 37th parallel of north latitude."

Since that time large parts of the original territory have been included in the present states of Nevada, Wyoming, and Colorado. The southern boundary, however, except in length, has remained unchanged. The present boundaries of the state are all meridians and parallels. It stretches from 37 degrees to 41 degrees north latitude, and from 109

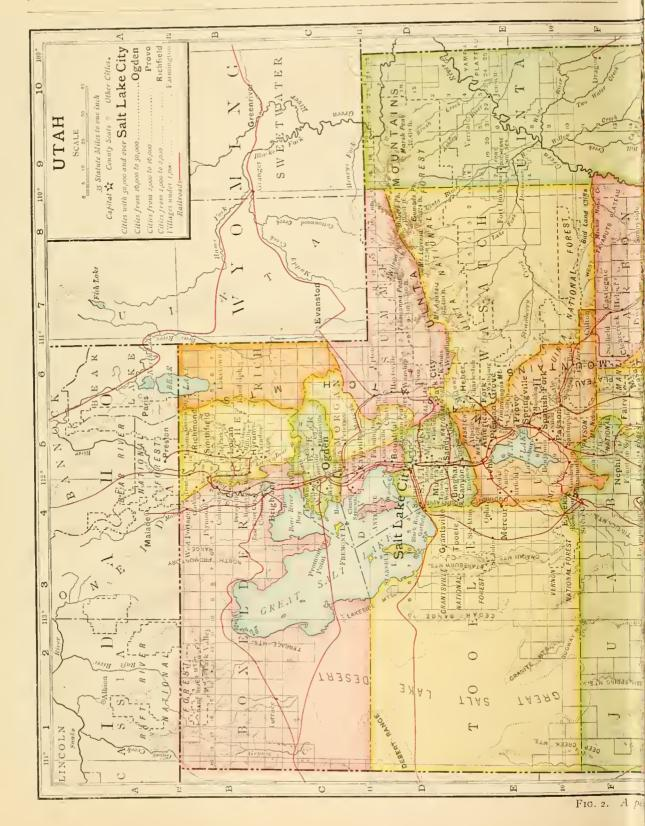
degrees 4 minutes to 114 degrees 4 minutes west longitude. (Fig. 2.) The area thus defined comprises 84,970 square miles, of which 2,780 square miles are water surface. This area is divided into twenty-seven counties. (Part III, p. 39.) Of these San Juan County is larger than Massachusetts, and Boxelder County is nearly as large as New Jersey.

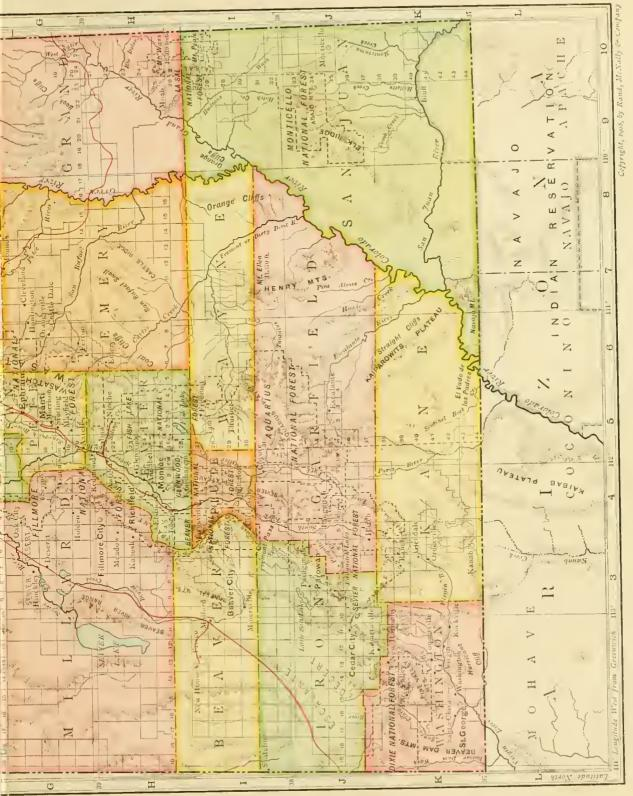
Owing to its position to the west of the best passes across the Rocky Mountains, Utah has shared in the railway commerce between the Central Western and the Pacific Coast states. Its larger cities have grown up near these passes because of their favorable location as railway centers.

Surface. The surface of the state is extremely varied and is naturally though roughly divided into two sections by the Wasatch Mountains. (Fig. 3.) These enter Utah in Cache County on the northern border, extending southward to about the middle



Fig. 1. A view of Great Salt Lake. Here may be seen Black Rock, one of the most historic landmarks of the state.





ical map of Utah.

of the state. Beyond that point, losing their identity as ranges, they continue southwestward almost to the border of the state in a series of high but gradually descending plateaus. To the east of these ranges lies the plateau region, and to the west the Great Basin with its interior drainage. (Fig. 3.)

The plateau ranges from 6,000 to 8,000 feet in height, above which rise groups like the Henry, Abajo, and La Sal mountains, 11,000 to 13,000 feet high. Into this great plateau on the south the Colorado has cut

its world-famous canyon. This is an enormous gorge cut by the river from the plateau surface far down into the nearly horizontal rocks. Below may be seen the isolated peaks left between the small side streams that are actively engaged in cutting back into the plateau. From the river level, several thousand

feet below, these peaks rise like veritable mountains, higher and fully as grand as any to be found among the Appalachians. In some places the streams have tunneled a way beneath the horizontal strata at the top of the plateau, thereby

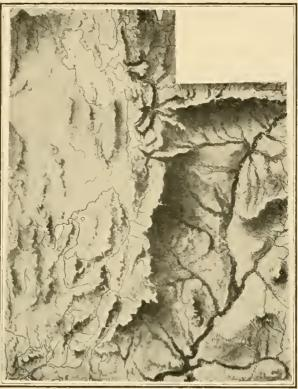


Fig. 3. A relief map of Utah.

forming great natural bridges. (Fig. 5.)

The Great Basin west of the Wasatch Mountains is really a region of many basins or broad valleys divided by narrow mountain ranges. Some of these basins are isolalated: others are connected or separated by the short mountain ranges. These ranges rise above the plain from only a few hundred to about three thousand feet. They are known as the Basin Ranges, and are block mountains. We call them block mountains, because they are blocks of

strata which have been broken and slightly tilted, and not folds of strata like the Uinta Mountains to the northeast. Generally the higher portion of each block is on the west, so that the block faces the west in a steep front and east slopes gently down to the floor of the plain. The steep side represents the

line along which the rocks have been broken, or faulted, and later tilted. The edges of the blocks are not regular, as might be expected from the process of formation, but irregular because running water has cut valleys back into the

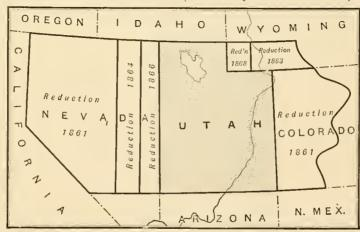


Fig. 4 The original area and reductions of the territory of Utah.



Fig. 5. A view of the great natural bridge in San Juan County. The width of the great span is ninety-four feet, the highest elevation from top to bottom one hundred eight feet, while the roadway at the top is thirty feet wide.

blocks, and earved them into numerous peaks and ridges similar to those of other mountains.

The western front of the Wasatch Mountains is formed by a great uplift similar in character to that which has caused the general outline of the block mountains. The

displacement, which began ages ago, and is still in progress, has slowly raised the great escarpment (Adv. Geog., p. 34) to the west until it has amounted to many hundreds of feet. Some of this uplift has been removed by the rivers, and as a result of this crosion peaks like Timpanogos (12,300 feet) (Fig. 7) have been left. That portion known as the Wasatch Plateau (Fig. 3) has an elevation ranging from 8,000 to 11,000 feet. Aquarius Plateau, farther south, has about the same elevation.

During the development of the Wasatch escarpment a small block was cut from the Wasatch group, and, as a result of this, the mountain front has two escarpments from Ogden northward to the state line. Between the two escarpments lies the beau-



Fig. 7. Timpanogos Peak, Wasatch Mountains. These mountains abound in grand and rugged scenery.

tiful mountain-rimmed Cache Valley, thirty miles long and very nearly ten miles wide.

The Uinta Mountains are a broad, dome-

like uplift 100 miles long and cut off to the north by a fault. In the center of this great arched rock the strata are horizontal. Owing to its height, rivers have been able to cut deep into this area and have formed many picturesque canvons and valleys. The highest altitudes in the state are found in the Uintas. (Fig. 6.) Gilbert Peak with an elevation of 13,687 feet reaches the greatest height, but it only slightly exceeds Emmons Peak (13,624 feet), Wilson Peak 13,300 feet), Mount

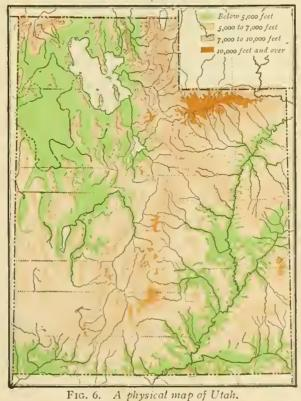




Fig. 8. Glaciated area in the Uintas at the head of Weber Canyon. Ice passed over this section so recently that the rock has not yet had time to weather into soil.

Lovenia (13,250 feet), and Tokewanna Peak (13,200 feet).

This whole region is so high that once, like many of the peaks of the Wasatch, it was covered by glaciers which crept far down the valleys. The evidence of the glaciers is seen in the boulder-covered moraine ridges, and in the hundreds of glacial lakes (Fig. 16) which add much to the beauty of a region renowned for the grandeur of its scenery.

outcrop within the state, and from which through erosion

the soils have been derived, vary greatly in character. (Figs. 8, 9, and 11.) In the heart of the Uintas and in the Wasatch Mountains extremely ancient crystalline rocks are found. The larger portion, however, of the rocks of these mountain masses is of much more recent date. The history of the development of the country from the early times to the present is long and complicated. Only a few of the more important chapters of that wonderful history can be given here. The great earth movements which have caused the uplifts which have already been described are recent events, obviously later in date than the

formation of the stratified rocks which have been uplifted so many thousands of feet

Long, long ago the area of the present state of Utah lay beneath a shallow sea which covered a large portion of the western United States. Into this great body of water the rivers carried detritus from the lands round about it, and from this river-borne material the strata now seen in the plateaus were formed. During the earlier period of uplift, where the Uinta and Wasatch mountains now stand, great lakes were formed. These lakes were partly filled by the work of the rivers, and were thus changed into swamps in which

> vegetation abounded. The remains of this vegetation is now seen in the coal deposits of the state. (Fig. 39.)

> At a later period, elevation began anew and is still in progress. As the region slowly rose the rivers kept on cutting back into the rock masses, and thus were formed the great valleys later occupied by glaciers. Since the period of glaciation comparatively little erosion has been accomplished. (Fig. 8.) Yet the rivers are constantly and actively at work cutting deeply into the



Geology. The rocks which terop within the state, and the state, and the state is a remarkable example of rock sculpture.

rising rock masses, and carrying away and



Fig. 10. Conglomerate near Echo. This rock weathers so rapidly that little vegetation grows on its slopes.

distributing the detritus furnished by the weathering and decay of the rocks. (Fig. 10.)

Soils. The soils of Utah are chiefly alluvial. In the river valleys and on the plain of the Great Basin wherever water is available the coarse or fine detritus which has been brought



Fig. 11. Rim of Buckskin Mountain, the roughest country in the world. The great irregularity of the uplift is the result of cutting and not of elevation.

down by the rivers is devoted to agriculture. The soils formed directly by decay of the

underlying rocks are found chiefly at high levels and are not used in agriculture.

Drainage. With the exception of the northwestern portion of the state where the waters all flow northward to the Snake River, the rivers of Utah, like the surface, are divided into two groups. The plateau section of the state is drained by the Colorado and its tributaries. The Great Basin is a region of interior drainage: that is, its streams do not flow to either ocean, but the waters collect in the valleys and then sink into the ground or are evaporated. The Green River (Fig. 15) drains the northern portion of the plateau by means of its



Fig. 12. Bridal Veil Falls, Provo Canyon, in a region of great scenic beauty which annually attracts many visitors.



Fig. 13. Grand River and La Sal Mountains. This isolated mountain group rising out of a desert plateau is of volcanic origin, with summits ranging believen 11,800 and 13,000 feet in altitude.

tributaries, Henrys Fork, Duchesne, White, Price, and San Rafael rivers. The Grand River (Fig. 13), which drains the west central portion of Colorado, flows into the Green and with it forms the Colorado. The Colorado, in the southeastern portion of the state, receives several tributaries from the west and one large tributary, the San Juan, from the

east. Fremont or Dirty Devil River, Escalante River, Paria River, and Virgin River drain the high plateau of southern Utah, and the San Juan drains parts of New Mexico and Colorado. In certain places these streams have cut deep picturesque valleys, and along their courses are found the richest alluvial soils of the plateau section.

The drainage of the Great Basin is interesting not only because the Basin is the greatest area of interior drainage in the United States, but because its present drainage differs so greatly from that of the remote past. The larger part of the Great Basin lying within the bounds of Utah



Fig. 14. A view of Weber River near Peterson, Morgan County. In the distance may be seen Cottonwood Mountain.

was once occupied by a great fresh-water lake that drained north to the Snake River. This lake covered an area of 19,760 square

miles and in places was more than a thousand feet deep. It had a length of 346 miles; its greatest width was 145 miles; and its shore line



145 miles; and Fig. 15. A scene on Green River. This stream affords an inexhaustible supply of water for irrigation.

approximately 2,550 miles. Winds beat the lake and formed great waves that dashed the waters against the shore. The action of waves and eddying currents along the shore line resulted in such peculiar beach forms and deposits as are now to be seen in process of development along the shore of any great lake or of the ocean. As the water dried away, these water-made forms were exposed to view. To-day these old shore lines plainly recorded high up on the mountain sides are, next to the mountains themselves, the most conspicuous features of the Basin area. At Provo and at Salt Lake City the old shore line is especially conspicuous and may be seen running along the sides of the hills as clearly now as when first revealed. Above the horizontal terraces may be seen the gullies and ridges due to the work of running water, while below the shore line all the land features are more or less horizontal.

This great lake, long since dried up, is known as Bonneville in honor of Captain Bonneville, who first visited this region in 1831, and who gave to the world the first account of this wonderfully interesting region.

During the existence of Lake Bonneville the climate was more humid or moist than it now is and abundant streams flowed down the mountain sides. The higher mountains were covered by glaciers, and a valley glacier extended down from the Wasatch Range in Little Cottonwood Canyon to the shores of the lake itself.

The rock waste or fine detritus washed into

the lake settled to the bottom or floor of the lake and, as the waters dried away, a flat plain covered by rich alluvial soil was revealed. To the

west the soil of the plain is so full of salts that it is barren and has been called the "Great



Fig. 16. Lake Lucie, a glacial lake in Logan Canyon.

As a result of the blocking of ancient valleys with glacial drift, Utah abounds in beautiful lakes.

American Desert." In the east, where water is available for cultivation, this plain is a region unsurpassed in fertility. To-day in the lowest portions of the old lake floor are found the three lakes, Great Salt, Utah, and Sevier. Salts derived from the rocks of the land were dissolved in the great mass of water

in Lake Bonneville. As evaporation reduced the old lake to the present smaller lakes, these salts have been left behind. Then as the waters decreased in amount they grew more and more salty. Hence the waters of the lowest of the present lakes, Sevier and Great Salt, are extremely salt.

While these lakes receive several small tributaries from the higher, moister regions about them, only a small number of the streams formed in the block mountains reach these bodies of water. The larger number of streams waste away or their waters are absorbed in the soils at the foot of the mountains, hence they disappear as streams.

Sevier River flows down from the central plateau section and, after cutting its way

through the western ridge of the Wasatch Mountains, flows into Sevier Lake. The Provo River, the Weber River (Fig. 14), and the Bear River (Fig. 25) all rise in the western end of the Uintas and



from the rocks of the land were dissolved in the great mass of water

Fig. 17. The pavilion at Saltair, Great Salt Lake. The lake is widely known as a pleasure and health resort, and chief among the beautiful and attractive places along its shores is Saltair.

contribute the volume of their waters to Utah (Fig. 18) and Great Salt lakes. These lakes are connected by the Jordan River.

The valley of the Provo in the lower portion is renowned for its fertility, and that of the Weber forms the natural gateway for railroads (Fig. 52) through the Wasatch

Range. The Bear River, rising in Utah, flows northward through a portion of Wyoming, then reënters the state in Rich County, but soon crosses again into Wyoming and Idaho before it finally returns to the state and makes its way to Great Salt Lake. It flows through Cache Valley, heretofore mentioned, and receives several important tributaries from the western spurs of the Wasatch Mountains. These mountain streams follow pathways having steep slopes and afford excellent water power, which is beginning to be utilized for the development of electricity.

Great Salt Lake. Great Salt Lake (Figs. 1 and 17) is the largest and most interesting body of salt water in the United States. With an area of 2,375 square miles and a depth vary-

ing from forty to seventy feet, it is one of the large lakes of the country. Its level varies constantly. Some years it is very low. As the amount of water decreases the percentage of salt increases,



Fig. 18. On the shore of Utah Lake. It lies in one of the most beautiful and fruitful valleys in the state and is much frequented by sportsmen and pleasure seekers as a fishing, bathing, and boating resort.

then when the lake fills up slightly, the water gradually becomes less salty. The percentage of salt in the water varies from 18 per cent to 25 per cent, constituting at times onefourth the whole bulk. At all times the lake is too salt to sustain life in any species of fish. The density of the briny water is great enough to support the human body without effort, and makes bathing in the lake a great pleasure. Bathing in Great Salt Lake, which began with the arrival of the first band of settlers, has yearly attracted increasing

numbers of visitors. Among the beautiful resorts that have been developed along its shore is Saltair (Fig. 17), visited each year by more than 200,000 people.

Climate. Owing to its position between two mountain ranges which act as barriers to moisture-bearing winds, the climate is exceedingly dry and the annual rainfall (Fig. 19) is not more than one-half as great as that of the more eastern Atlantic states.

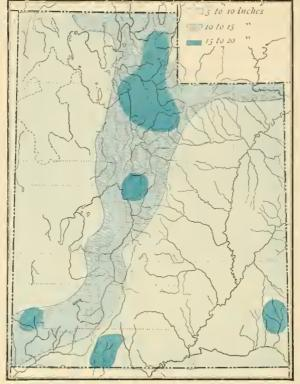


Fig. 19. The mean annual rainfall of Utah.

Variation, however, is wide. At Salt Lake City, within the region of heaviest rainfall, the yearly average is sixteen inches; in the extreme southwest it is less than seven inches (Figs. 20 and 21): the average for the whole state being about twelve inches. The range of altitude within the state is more than 10,000 feet hence in a region with so great a range of relief it follows naturally that variations in temperature are correspondingly great. The mean temperature for January ranges from 24.1° at Snowville in

the extreme north to 27.9° at Salt Lake City, and to 35.8° at St. George in the extreme southwest. In like manner the July averages range from 69.5° to 75.5° and 83.1°. (Fig. 22.) The rainfall is greater on the higher ranges, and in these regions snow accumulates to a great depth. Elsewhere the snowfall is light. In the north the winters are cold and severe, while in the south they are extremely mild. Because of the extreme



Fig. 20. The average annual rainfall at Salt Lake City and St. George.

dry and in places extremely rich in salts. It is estimated that the amount of water evaporated from Great Salt Lake is not less than eighty inches annually. The climate of Utah is healthful and invigorating. It is highly favorable for agriculture, and wherever water is brought to the surface, either by rains or irrigation, crops grow luxuriantly.

Plants and Animals. The vegetation of Utah is varied, as is to be expected in a region having such a wide range of climate. It ranges from the plants characteristic of hot countries, found in the southern valleys, to those of the far north, growing in the higher mountain areas. Because of this great variation in climate the number of kinds of plants compared with the quantity is very great. The arid regions are sparsely covered with vegetation, but in places support a growth of sagebrush and other plants, some of which afford good winter forage for sheep. The hot region in the extreme southwest abounds in plants characteristic of that section. Of these the cacti, of which the vucca or Joshua tree (Elem. Geog., Fig. 186) is perhaps the most interesting, are the more numerous.

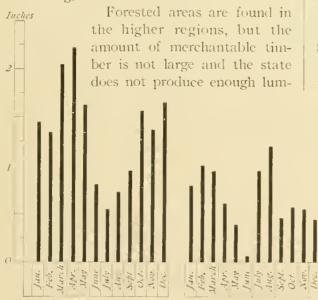


Fig. 21. The average monthly rainfall at Salt Lake City and at St. George.

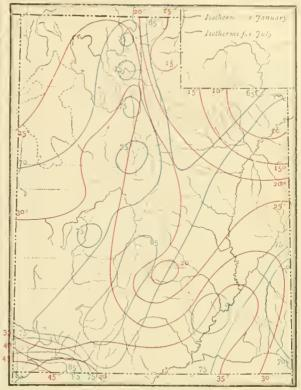


Fig. 22. The mean temperature of Utah in January and July.

ber to supply the home demand. Hence lumber is an important article of import in Utah. A large part of the timbered area of the state is now included in the United States forest reserves. (Fig. 23.)

Throughout the reserves the cutting of timber is restricted and grazing is controlled.

Under these conditions the growth of underbrush is protected, and the forest resources are being so used as to insure a timber supply for future generations. A reckless use of the forest resources of a state means not only a lack of timber for future needs, but the deforested regions would shed the rain rapidly and the supply of water for irrigation would therefore be decreased seriously.

The valuable timber trees are the yellow and lodge-pole pine, the Douglas spruce, and the balsam fir. Many other trees, such as the juniper, piñon, and cottonwood, are found in the ravines, on the tablelands, and along the ridges and principal streams. They are of use locally but are not important as timber trees

Although there are many species of wild animals in Utah, owing to the small rainfall and scanty vegetation they are not found in great numbers. Antelope and deer exist in a few localities. The bear, coyote, lynx, beaver, and mountain lion are seen in many sections, and a small herd of bison is kept on Antelope

Island in Great Salt Lake. The jack rabbit is so destructive to crops in Sanpete, Sevier, and several other counties as to be a great pest. Game birds abound in certain sections, affording game for sportsmen and hunters. Trout are abundant in all the mountain streams and the black bass has been introduced and is plentiful in Utah Lake.

History. The first white men to enter the region which is now Utah were Spaniards sent by Coronado. Under the leadership of Càrdeñas they reached the Colorado

River in 1540. In 1776 two Franciscan friars, Escalante and Dominguez, seeking a direct route to the Pacific, went from Santa Fé to Utah Lake. (Fig. 24.) About the year 1825 trappers came into the country, and later a few immigrants passed through on their way to California and the Oregon country. At this time the Indians were the only inhabitants of the region.

The real history of the state began in 1847,

when a little band of Mormon exiles led by Brigham Young entered Salt Lake Valley. The Mormons had suffered much because of their religious beliefs. Therefore, in 1845, when the Fremont expedition made known and opened the way to this remote region, Young, who had long desired to remove with his followers to the Far West, resolved to migrate to the new country. Driven from their homes in Illinois and Missouri, the Mormons bravely started out on the long

and toilsome journey in search of a place where they might build up new homes, and, unmolested, worship in their own way. Although the region to which they then migrated formed part of Mexico, the immigrants, loyal to the country they had left, unfurled on Ensign Peak the Stars and Stripes. (Fig. 24.)

As a result of the war with Mexico, in which the Mormons bravely bore a part, this territory, by the treaty of Guadalupe-Hidalgo in 1848, was ceded to the United States. No immediate

provision being made by the United States for the government of the territory, the people set up a government under their church organization. In 1849, pending the action of Congress, the state of Deseret was organized, and admission to the Union was sought. Congress, however, refused to admit the state, but organized, September 9, 1850, the territory of Utah with Brigham Young as first governor.

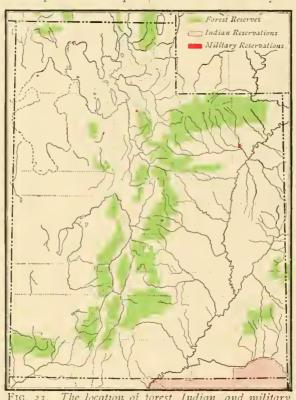


Fig. 23. The location of forest, Indian, and military reservations, 1908.

Immigrants continued to come into the region until in 1852 it contained about 15,000 people. The people then began spreading out into the valleys north and south of Salt Lake City, and wherever water for irrigation could be easily diverted towns sprang up.

Repeated attempts were made to have Utah admitted to the Union as a state, but not until July 16, 1804, was an Enabling Act passed. This act, signed by President

Cleveland, called for a constitutional convention, which met in Salt Lake City in the following March and framed the fundamental law upon which Utah, January 4, 1896, took her place among the states of the Union.

Industrial Growth. No sooner had the Mormons reached Salt Lake Valley than they began plowing the parched earth and making irrigating canals preparatory to planting a crop. From that time on agricultural pursuits (Fig. 29) have furnished employment for the main

body of the people.

The rich deposits of ore in the mountains often tempted the early settlers to forsake the cultivation of the soil for the occupation of mining. This their far-sighted leaders always discouraged, rightly believing that a stable commonwealth could best be built up by spending their energies in developing the land. Even with this precaution the colonists had much privation to undergo in order to maintain themselves. Drouth, devastating insects, and Indian attacks repeatedly threatened destruction to the colony.

These colonists, thousands of miles from eivilization, with poor transportation facilities, practically had to be self-supporting, therefore manufacturing and other industries were gradually developed. Good wagon roads, however, were built at an early day between Salt Lake City and all outlying settlements and were a most important factor in the early development of the territory.

Silver was discovered in 1857, and gold in 1864, in Bingham Canvon, where the first mine, the Old Jordan, was opened in 1863, and a little later mining became the occupation of increasing numbers of the people. The completion of the Union Pacific in 1869 gave Utah connection with the great markets of the country, and since that time the industrial and commercial growth of the state has been not only steady but rapid.

Irrigation. No other subject is of greater

importance to the material growth and development of Utah than irrigation. The rainfall being insufficient to produce average crops, success in agriculture must depend largely upon irrigation, by means of which water is conveyed to the land to be cultivated by open ditches or canals. These canals, often miles in length, are constructed at great cost.

The first settlers, the Mormons, located as near as possible to streams, springs, or lakes, and from these by means of ditches led the

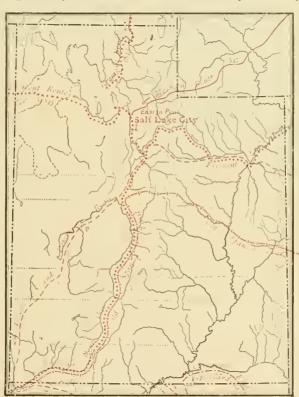


Fig. 24. The earliest explorations in Utah.

water to their fields. As new settlers came in these ditches were gradually extended. Hence it is seen that in America the Mormons were the pioneers in the modern practice of irrigation. The fact that the farmer must depend upon irrigation to raise his crops makes the water in any district of equal or



Fig. 25. Bear River Canyon, along the Bear River irrigation canal. This important canal supplies water to many thousand acres of land.

greater value than the soil. Before the water rights were decided by the courts the irrigation systems were in the hands of the local authorities, and usually an impartial as well as an economic distribution of the water was made. Irrigated farms were small and uniform in size, and disputes about water or the right to use it were rare. In some districts these early methods are still followed.

In recent years reservoirs have been built




Fig. 27. A field of sugar beets, Lehi. Sugar beets are always grown on irrigated land. The headgates seen in the foreground are used in regulating the flow of water into the field.

in different parts of the state for storing the surplus water, and in this way the water supply available for irrigation has been greatly increased. The national government is constructing, at large expense, a great reservoir in Utah County, and is planning other important extensions. These works, when completed, will still further increase the water supply of the state. In 1902 the Utah canals irrigated nearly 715,000 acres of land. The area now being irrigated exceeds 1,000,000 acres, and there are more than 7,000 miles of irrigating canals. (Fig. 25:)

Agriculture. In Utah agriculture has always been the chief occupation of the people (Fig. 29), and, owing to the fine soils and favorable climate, and to the excellent opportunity for



Fig. 26. A peach orchard in an irrigated district in Emery County. It lies in a valley traversed by the Green River, which affords an abundant water supply for irrigating wide tracts of rich agricultural lands.

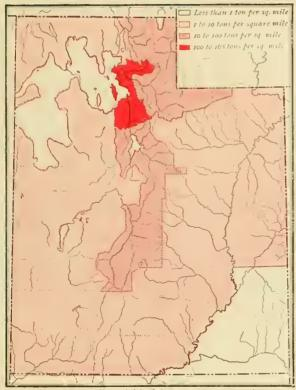



Fig. 28. The yield of hay per square mile, state report, 1905.

irrigation, it is a steadily growing industry. Only 3 per cent, however, of the area of the state as yet is devoted to farming. Probably the extremely dry regions where the soil contains much alkali will never be favorable for agriculture. In this state agriculture falls naturally into two general classes; that on



irrigated, and that on non-irrigated or arid land. Arid (Fig. 31), or dry farming as it is often called, is a comparatively new branch of the industry, but one rapidly growing in favor.

The growing of crops in the Great American Desert, as Utah was long called, without

the artificial application of water was scarcely thought of before 1860, and dry farming can hardly be said to have been begun before 1880. In the early 90's dry farming without irrigation was established in the northern counties of the state. People of the southern counties, however, did not believe that it could be made profitable below Salt Lake City. But the practice was gradually extended south, and dry farming is now successfully earried on in nearly every part of Utah. It can not be applied to all Utah soils, but is successful chiefly on heavy clay and light sandy soils. Six experimental arid farms have been established by the state, and these are demonstrating what crops may be grown without the aid of irrigation. It is estimated that there are 23,000,000 acres of land in the state that can be profitably devoted to dry farming. In 1905 nearly 100,000 acres of arid land were planted to

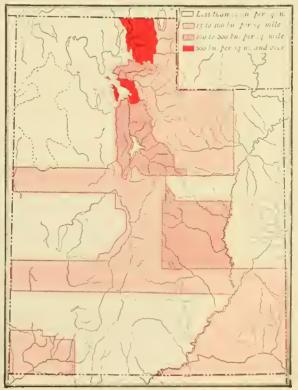


Fig. 30. The production of wheat per square mile, state report, 1905.



Fig. 31. A view of the arid farming district at Nephi, showing the method of plowing.

wheat, yielding about 1,500,000 bushels, or 15.3 bushels to the acre. In the future, probably, cereals, grasses, and similar crops will be raised largely on arid lands; while on the valuable irrigated farms such crops as sugar beets and fruit will be produced.

The principal agricultural crops in Utah are hay, chiefly lucern or alfalfa, wheat (Figs. 28, 30, and 32), oats, corn, barley, potatoes, and sugar beets (Figs. 27, 33, and 34), rye, fruits, and vegetables. Cotton thrives in the extreme southwest.

Horticulture. Both soil and climate invite the cultivation of fruits, and all varieties of temperate fruits thrive and yield abundantly. In the southern section of the state, in San Juan, Grand, and Washington counties, semi-

tropical fruits, such as the fig, pomegranate, almond, and grape, grow luxuriantly. The growing of grapes especially is now well established, and raisins of superior quality form an important product.

Previous to 1890 little attention was given to the growing of fruit except for family use. Since that time, however, many commercial orchards have been established and thousands of trees are planted each year. Practically all the fruit produced in Utah is grown on



Fig. 33. Thinning beets on a Utah Valley farm. The growing of sugar beets is one of the leading industries of the state.

irrigated lands. (Figs. 26 and 35.) It has been demonstrated, however, that in some parts of the state certain varieties can be grown successfully on arid lands. Much of the fruit grown in Utah, which is unusual in size and excellent in quality, is sent to New York and other eastern markets, where it is held in high favor. In 1903 the value of the fruit crop was nearly \$1,000,000.

Live Stock. Stock raising has always been

an important feature in Utah agriculture. The early settlers found the mountain slopes covered abundantly with excellent grasses, while the scanty vegetation of the desert included grasses and shrubs which



form an impor- F16. 32. A lucern field in an arid district in one of the central valleys.

Profitable crops of lucern, wheat, and other farm products are now grown in many sections of the state without irrigation.

Less than I ton fer sq. mile

and 5,501 geese. In

the same year the

21.307 stands of bees

in the state produced

more than 13,360,000

pounds of honey. The production is

increasing rapidly, as

Utah honev is widely

known for its purity

Sheep raising is by

far the most important

branch of the live-

stock industry. This

industry is largely con-

fined to the grass re-

gions of mountain and

desert areas that are

unsuited to agricul-

ture. In summer the

sheep are driven high

up into the mountains.

where they feed on

and flavor.

also afforded nutritious food for stock. The original flocks and herds increased until to-day the cattle, sheep (Figs. 36, 37, and 38), and horses number many thousands. In 1007 the value of live stock in the state was \$26,000,000. Of this sum \$11,000,000, or nearly one-half of the total amount, represented the value of the sheep. Much attention is given to the breeding of fine sheep, and nowhere else do we find finer Merino and Cotswold sheep parts of Utah. The

s to 15 tons fer square mile 1: to 78 tons per sq. mile than we do in some Fig. 34. The production of sugar beets per square mile,

state report of 1005.

wool produced by these sheep is remarkable for quality and weight, single fleeces sometimes weighing from forty to sixty-five pounds.

Cattle and mileh cows rank next to sheep in importance. Dairying is confined to the fertile valleys of the irrigated districts.

Horses form an important and growing item in the livestock industry, their value nearly doubling between 1900 and 1905. In 1905 there were 973,343 ehickens, 35,-315 turkeys, 11.866 ducks.

the luxuriant grass made possible by winter snows and rains. As cold weather sets in they are driven to the western deserts, where throughout the winter they secure food from the scanty vegetation and water from the light snows. Since a large part of the area consists of mountain and desert lands which

can never be profitable for agriculture, this branch of the live-stock industry will continue no doubt to flourish. The preservation of the National Forest Reserve and the regulation




Fig. 35. A fruit orchard in Davis County. All the irrigated lands are being given over to the growing of fruits, sugar beets, and other more profitable crops, and to the exclusion of grain and alfalfa.

of the number of animals that may graze on a certain area of land also tend to make the raising of sheep a mueli more permanent industry. This plan has already resulted in breaking up the vast herds common until lately throughout the state. Now we have smaller droves owned by many men instead of a few owners of eountless herds. This leads to more home feeding and hence to improved stock. The cattle industry also depends in great part on the summer feed found in the mountains.

Less than 50 fer sq mile
50 to 425 fer sq. mile and over

Fig. 36. The number of sheep per square mile, 1905.

Large numbers of cattle and sheep are also brought from the ranges in winter and fed on the farms. The production of wool, however,



Fig. 37. A flock of sheep on the range. The raising of sheep for wool is the most important feature of the live-stock industry in Utah.

remains the chief branch of the live-stock industry, Utah ranking seventh among woolproducing states. Like the growing of fruit, the live-stock industry is only in its infancy.

Minerals and Mining. By far the most important source of Utah's wealth is found in her enormous deposits of minerals. (Figs. 30 and 43.) While mining is the most important industry of the state, as vet only a small part of the available resources has been developed. The rocks of the Wasatch Mountains and those in the southern part of the state, covering an area of more than 2,000 square miles, contain workable deposits of excellent coal. (Fig. 39.) It is believed these deposits will, in the near

future, furnish more coal than is needed for home use. Up to the present time, however, not enough coal is mined to meet the increasing demands of manufacturing. Hence a large amount of coal is brought in from other states. Coal was discovered at Coal Creek near Cedar City in 1851, yet coal mining (Fig. 40) in Utah has been largely a development



Fig. 38. Cattle grazing in the Utah Valley.

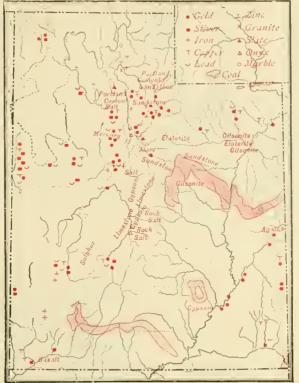
of the last twenty years. As the iron industry becomes more important annually the amount of coal used for making coke increases.

The mining of the precious metals, gold and silver (Fig. 43), increases constantly, and to-day Utah ranks third in the production of silver and sixth in gold. The first mining camp was opened in 1863 in the Bingham district. The leading mining regions to-day in the production of both gold and silver are the Bingham, Tintic and Park City (Fig.

65) districts. These three areas are widely known for their rich and productive mines. (Figs. 41, 42, and 45.) The ores are extremely

Tio. 10. Coal mines and coke ovens, Castlegate. Coal from this field produces coke which, as an ideal fuel for industrial plants, bids fair to rival the celebrated Connellsville product,

rich in copper and lead and in 1906 Utah was the third state in the Union in the production of lead and fourth in the yield of copper.



tic, and Park City (Fig. Fig. 39. The distribution of the leading minerals of Utah. smelted in the state.

The most important mines are the Ontario, Silver King, and Daly West at Park City; Highland Boy and Old Jordan at Bingham; Bullion-Beck, Centennial, Eureka, and Grand Central in the Tintic District; the Hornsilver at Frisco, and the Consolidated at Mercur.

Smelters for separating the metals from the ores are located at Bingham Junction (Fig. 46), Murray, Garfield, Sandy, Milford, and Ogden. By far the larger part of the ores produced are smelted in the state.

High-grade iron ores, especially of magnetite and hematite, are found in Utah, the richest deposits being in Iron County, in the southern part of the state. As yet little iron is mined except in Millard, Juab, and Utah counties. The immense deposits of iron (Fig. 39), practically unworked, are, however, of



Fig. 41. Head house, Galena mine, Binghum Canyon, Notice the aerial transway for sending the ore below.


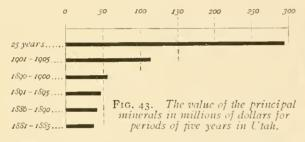


Fig. 42. Scene at a copper mine in Bingham Canyon. Here may be seen the steam shovel used in this district for the shallow mining of copper ore.

great value and, with the increased development of the state, the manufacture of iron is destined to become an important industry.



Many deposits of the less common minerals are found in the state. (Fig. 39.) Asphalt is obtained from the minerals gilsonite and



Fig. 44. A Portland cement factory in Weber Canyon.

Each year the amount of cement used in Utah is more
than doubled, and all is produced at home.

elaterite. They are mined so extensively in Uinta County that Utah ranks third in the Union in the production of asphalt. Many of the streets of Salt Lake City and Ogden are paved with asphalt manufactured in the state. The harder varieties of these minerals are used for making varnish. Extensive beds of gypsum are found in Sevier Valley, in Juab, Sanpete, and Sevier counties. Large quantities are mined and manufactured into plaster, which is an important product in Utah. There are large deposits of sulphur in Beaver and Millard counties, and salt occurs in the valley of the Sevier from Nephi to Salina. Salt also forms a very large portion of the



Fig. 45. A sampling mine in Bingham Canyon. Here the ore is concentrated, or separated from the rock, and only the richest shipped to the smelter.

solid matter of Great Salt Lake. (Fig. 48.)

The state is rich also in building and ornamental stones as well as in cement-producing rocks. The cement industry is being extensively developed, and large plants for the manufacture of Portland cement are now in operation at Salt Lake City and in Weber Canyon. (Fig. 44.)

Granite from the Wasatch Mountains is quarried for local building purposes. The temple at Salt Lake City is built of this rock. (Fig. 64.) Sandstone is, however, more largely quarried for use in building than any other rock. The chief centers of sandstone production lie in the southern part of the



Fig. 46. A smelter at Bingham Junction, where gold, silver, lead, and copper are separated from the ore. The smelting of ores is one of the largest industries in Utah, as it is in all the other Plateau States.

state. Oölitic limestone, a rival of granite as an ornamental building stone, is found in Sanpete County and was used in building the temple at Manti.

Marble and Mexican onyx are also quarried to a limited extent for ornamental purposes.

and the rich deposits of clay are just beginning to be used in the manufacture of brick and tile

Fig. 47. The growth of manufacturing industries shown by the value of products in millions of dollars, Manufactures. The 1870.

in 1890. By 1906 the value of the products rose to nearly \$30,000,000. (Fig. 47.) In the last named year the industrial works of the state gave employment to more than 8.000 persons, and engaged a capital of more than \$26,000,000.

nearly three times as great as

The immense deposits of iron in the southern part of the state. with a vast coal supply near at hand, make probable in the future great iron and steel works, which would give em-

ployment to many people and thus create increased demand for agricultural products.

At present the most important manufacturing industry is the smelting and refining of copper, silver, and gold ores. (Fig. 46.)

In the year 1905 copper smelting was the

leading single industry of Utah. The manufacture of beet sugar (Fig. 50) is rapidly becoming a great industry. In 1908 there were

location of Utah, between two mountain ranges and at a long distance from the great manufacturing centers of the country, makes transportation expensive. Naturally this adds greatly to the cost of manufactured

products brought into the state. At the same time the state has an inexhaustible supply of coal, and the numerous falls and rapids in the streams afford abundant water power. These conditions, the great cost of imported products, and the abundant fuel and power at hand, naturally encourage home manufactures. In 1900 the value of the manufactured products exceeded \$21,000,000, being

six factories in operation. These are located at Ogden, Lehi, Logan, Garfield, Provo, and Lewiston. During the years 1906-1907 the combined product turned out by these factories was 80,848,000 pounds of sugar. This



Salt piles, Great Salt Lake. The water from the lake is con incled into ponds and evaporated, and the salt scraped into heaps.

jorms one of the commercial industries of the state.



Fig. 40. Woolen mills at Provo. Established by Brigham Young in 1872, they were the first erected west of Chicago, and are now the largest woolen mills west of the Missouri River.

product gave Utah fourth rank among the beet sugar-producing states of the Union.

Canneries, creameries, condensed milk factories, flouring mills, candy factories, lumber and planing mills, foundries, machine shops, tanneries, shoe factories, woolen mills (Fig. 49), and knitting factories are among the industrial institu-

tions which convert the raw materials of the state into the finished products.

Transportation and Trade. Owing to its position Utah is entirely dependent upon the railroads (Figs. 51 and 52) for the movement of its imports and exports. On May 10, 1869, the Union Pacific from the east and the Central Pacific from the west met at Promontory Point. For the first time Utah was in quick connection with the ports of the Pacific coast and the manufacturing regions of the Central and Eastern states. In 1870 a railroad was built from Ogden to Salt Lake City, and in 1883 the completion of the Denver & Rio Grande gave a second route to the east. Mining enterprises caused the building of many short lines connecting

the mining towns with the larger cities. The latest railroad line extended across the state was the Salt Lake Route from Salt Lake City to Los Angeles. This road gives Utah a new outlet to the Pacific. The line runs through the southern section of the state and has opened up to agriculture and grazing large areas of hitherto unoccupied lands.

With competition the necessity for shorter routes was seen, and this resulted in the building of the famous cut-off across the northern end of the Great Salt Lake. This road, built on trestle (Fig. 51) over some places where the water is thirty feet deep,

has shortened the route to San Francisco forty-three miles and has materially decreased the time of traveling from Salt Lake City or Ogden to the coast.

Over these various roads the agricultural, mining, and some of the manufactured

Fig. 50. A sugar-beet crusher, Provo. In the foreground may be seen 7,000 tons of beet root awaiting the crusher.

The juice will be pumped to the sugar refinery at Lehi, twenty-five miles away.

products of the state, like sugar and cloth, are sent to the great markets of the country;




Fig. 51. The railroad cut-off across Great Salt Lake.
The lake is bridged by a single stretch of track
fourteen miles long, built on piles driven
into the sand beneath the water.

while in exchange they bring to Utah machinery, clothing, furniture, and staple groceries. Owing to the great cost of transportation, however, the external trade of the state is small compared with that within the state. In 1870 there were only 257 miles of railroad lines in operation in Utah. By 1890 this mileage had increased to 1,265, and in 1908 amounted to about 2 000 miles.

Government. The government of the state of Utah is divided into three separate and independent depart-

ments; the executive, the legislative, and the iudicial.

The executive department of the state consists of a Governor, Secretary of State, State Auditor, State Treasurer, Attorney-general, and Superintendent of Public Instruction, each of whom holds his office for a term of four years, during which time he must reside at Salt Lake City, the seat of government. The Secretary of State or the President of the Senate succeeds to the governorship in case of vacancy, and serves until a new governor is elected at the next general election.

The Governor is commander-in-chief of the military forces of the state. He has power to veto any measure passed by the Legislature and thus prevent its becoming a law, unless it is afterwards ratified by a two-thirds vote of each house, when it becomes a law notwithstanding the




Fig. 52. View of a railroad on its way through Weber Canyon.

veto of the Governor. The Governor, the Justice of the Supreme Court, and the Attorney-general constitute the Board of Pardons with power to grant pardons after conviction in all cases except for treason and sentences under impeachment.

The legislative or law-making power is composed of a Senate of eighteen members elected for four years, and a House of Representatives of forty-five members elected for two years. The state is divided into twelve senatorial and twenty-seven representa-

tive districts. The Legislature meets biennially in regular session in the city hall (Fig. 63) at the seat of government, Salt Lake City, and opens on the second Monday in January after the election of members of the House of Representatives. On extraordinary occasions the Governor may convene the Legislature in special session to transact business too urgent to await the regular session.

The judicial power of the state is vested in the Senate sitting as a court of impeachment, in a Supreme Court, in district courts, in justices of the peace, and other inferior courts.

The Supreme Court of Utah consists of three judges elected by electors of the state at large for a period of six years. It must hold at least three terms each year in the capital city. The state is divided into seven judicial districts, the judges of which hold office for four years.



Fig. 53. The Federal Building, Salt Lake City.

The Legislature provides a uniform system of county government. Precinct and township organizations, the incorporation, organization, and classification of cities and towns are established and regulated by general laws. Women may vote and may hold office equally with men in this state



Fig. 54. View of the Agricultural College, Logan.

Utah has two senators and one representative in the National Congress.

State Institutions. The state institutions are educational, charitable, and penal. The educational institutions are the State University, situated at Salt Lake City (Fig. 55), the Agricultural College located at Logan (Fig. 54), and a school for the deaf and dumb and the blind at Ogden. An insane asylum is located at Provo, and there is an industrial or reform school at Ogden. The State Penitentiary is situated at Salt Lake City.

Education. The present school system was established in 1890. The state constitution and the laws provide for the maintenance of a public school system including all the grades from the kindergarten to the university. In Utah all cities with a population of 20,000 or more are known as cities of the first class; all cities with more than 5,000 and less than 20,000 are known as cities of the second class. The state is divided into school districts, and each city of the first or second

elass constitutes a school district; each county comprises one or more districts. The State Superintendent of Public Instruction has charge of the administration of the system of public instruction and a general oversight of the business relating to the district schools of the

state. Associated with the State Superintendent in the work is the state Board of Education.

Each city of the first or second class has a board of education which has charge of the public schools of the city apart from the county. In each of the county districts a board of three trustees has charge of the local school affairs, and a county superintendent oversees the schools within the county. Schools of ordinary grades are maintained in the various districts, and kindergartens may be established wherever possible. High schools may also be established in the cities and counties.

There were, in 1906, 668 common schools in 338 districts of the state. Of this number 417 were graded and 251 mixed schools. There were thirty-four high schools. In these schools were employed 567 male and 1,325 female teachers governed by 47 superintendents and supervisors, and 1,000 members of school boards. In the same year



Fig. 55. The State University, Salt Lake City.

77,947 pupils were enrolled in the schools: 4.716 were promoted from the eighth grade, and 235 graduated from the high schools. The cost of the public schools for the year was \$1,976,121.42, while the value of the school property amounted to more than \$1,600,000. The public school system is supported by legislative appropriations, state and local taxation, and by the proceeds from sales of lands granted by the United States government for the purpose.

in each township in the state are set aside for school support. This amounts to about 5,760,000 acres in Utah.

The University of Utah (Fig. 55), situated at Salt Lake City, was founded as the University of Deseret in 1850. It comprises a preparatory school (of high school grade), the State Normal School, the State Normal Kindergarten, the State School of Mines, and a regular department for college training. The site of the University and allied schools is on sixty acres of land presented by the

Cedar City

Four sections of land Fig. 56. The leading educational institutions of Utah.

national government from the Fort Douglas Military reservation in Salt Lake City. A branch normal school is conducted at Cedar City, Iron County,

The Agricultural College (Fig. 5.1) is located at Logan in the beautiful Cache Valley one hundred miles north of Salt Lake City. Its courses comprise instruction and practical training in agriculture, commerce, and domestie and mechanic science and arts. This also is one of the state's chief educational institutions. It is designed to prepare students

for practical life by emphasizing that side of their education. Agricultural experiment stations near St. George and Lehi in connection with the college are supported by the federal government.

The state school for the deaf and dumb and the blind, and a state industrial or reform school, are also maintained in Ogden. These are governed, like the University of Utah and the Agricultural College, by a board appointed by the Governor and approved by the Senate.

THE LEADING EDUCATIONAL INSTITUTIONS OF UTAH

COLLEGES AND UNIVERSITIES

- r Beaver Branch of Brigham Young University, L. D. S., Beaver
- 2 Brigham Young College, L. D. S., Logan.
- 3 Sacred Heart Academy, R. C., Ogden.
 4 Weber Stake Academy, L. D. S., Ogden
- 5 Brigham Young University, L. D. S., Provo.
- 6 All-Hallows College, R. C., Salt Lake City
- 7 Latter Day Saints University, L. D. S., Salt Lake City.
- 8 Rowland Hall, P. E., Salt Lake City

- 9 St. Mary's Academy, R. C., Salt Lake City 10 Salt Lake Collegiate Institute, Presb. Salt Lake City.
- 11 University of Utah, State, Salt Lake City
- 12 Westminster College, Presb., Salt Lake City

SCHOOL OF TECHNOLOGY

1; Agricultural College of Utah, Logan

PUBLIC NORMAL SCHOOLS

- 14 Branch Normal School, Cedar City
- 15 State Normal School, Salt Lake City

Besides these schools supported by the state, there is a number of private and church schools maintained independent of state aid, some of which are

Total native born



Fig. 57. The Latter-Day Saints University at Salt Lake City.

spent annually for education. Text-books are furnished free. Domestic and industrial work are receiving increasing attention. At several places there are do-

doing excellent work. (Fig. 56.) Among the important ones are the Brigham Young University at Provo (the pioneer Mormon school in Utah, richly endowed by Brigham Young,

1890_ 1890_ 1.5 | FIG. 58. The population in tens of thousands and density of population per square mile at each Federal Census.

its founder, and with a branch at Beaver), the Latter-Day Saints University (Fig. 57), Sheldon Jackson or Westminster College (a Presbyterian institution), All-Hallows College (Roman Catholic), Roland Hall (Episcopal school for girls), and St. Mary's Academy, all of Salt Lake City; the Brigham Young College, Logan; the Weber Stake Academy, and the Sacred Heart Academy, Ogden.

The state makes liberal provision for the free education of all. Utah is among the first states of the Union in the amount per capita

20 30 40 50 60 70 80 90 100

Native to state

Illinois_______

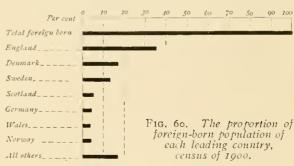
New York______

Ohio______

Fig. 59. The state of birth of the native-born population and the percentage of persons from each specified state living in Utah, census of 1900.

mestic and physical laboratories of the most approved kind.

Population. Utah had, in 1900, a population of a little more than 275,000 people, or about three and four-tenths inhabitants to the square mile. (Fig. 58.) With this population it ranks forty-third among the states of the Union. Outside of the irrigated districts and the mining regions, in which are gathered the greater part of the people, the population of Utah is sparse. In fact, more than one-



half of the state has less than two inhabitants to the square mile.

Immigration, chiefly from foreign countries, is constantly increasing the population. In 1900 the foreign-born population was 53,777, or approximately one-fifth of all the inhabitants of the state. (Fig. 60.) English, Danes, Swedes, Scotch, and Germans are the most numerous of the European peoples that have migrated to Utah.

Of the native-born population (Fig. 59) more than four-fifths were born within the state.

II. GROWTH AND DEVELOPMENT OF CITIES AND TOWNS

Distribution of Cities and Towns. The population of Utah is not uniformly distributed over the state, but is chiefly grouped in a strip extending along the entire western base of the Wasatch Mountains. (Fig. 61.) This wide mountainous belt is cut by numerous valleys, and it followed naturally that exploration and settlement should be along these valleys.

While about one-third of Utah's population is

gathered into incorporated places the number of its large cities is small, there being only four containing more than 8,000 people. The number of small towns is unusually large. This is due to the plan the first settlers, who were all farmers, followed of grouping their homes around a common center, in order to have the advantages of town life.

Salt Lake City and Neighboring Cities and Towns. Salt Lake City (Fig. 62), the capital of Utah and county seat of Salt Lake County, the chief city of the valley and of the state, is the most important city between Denver and the Pacific Coast. It is located on the Jordan

River and is about twelve miles from the shore of Great Salt Lake. A few miles to the east of the city the abrupt face of the Wasatch Mountains rises more than a thousand feet above the valley, and a little farther to the west rises the Oquirrh Range, famous for its mineral wealth.

The city is the distributing center for a vast area important for mining and also for stock raising and farming, and its interests are chiefly commercial. As the headquarters for several large mining and smelting companies and mineral mills, it receives material gain from the rich mineral deposits of the near-by states of Nevada, Idaho, and Colorado in addition to those of Utah. The industrial establishments include car shops, breweries, candy factories, a cocoa factory, shoe factories foundries and machine shops, lime and cement works, saddlery and harness factories, a picture factory, tobacco, cigar, and cigarette shops, and lumber mills.

The city has an area of more than fifty square miles. It was planned on a grand scale, most

of the blocks containing ten acres each. The streets are wide, regular. and very generally lined with shade trees, while a network of irrigation ditches covers the whole city. Most of the wards have a public square of nearly ten acres. Liberty Park (Fig. 62) contains one hundred ten acres. Salt Lake City has fine water and sewer systems, as well as an excellent street-car service

There are ten banks, a clearing house, two stock exchanges, and several loan incorporations. The purchase of bullion amounts to more than \$15,000,000 annually. There are also many flourishing mercantile establishments,

the largest of which sells goods amounting in value to more than \$4.500.000 annually. The city contains a number of handsome buildings; the most imposing being those erected by the Mormon Church. The great Temple (Fig. 64), built of fine white granite quarried in a mountain canyon a few miles south of the city, is ninety-nine feet wide and about one hundred sixty-six feet long. The main building is a little more than one hundred seven feet high with six

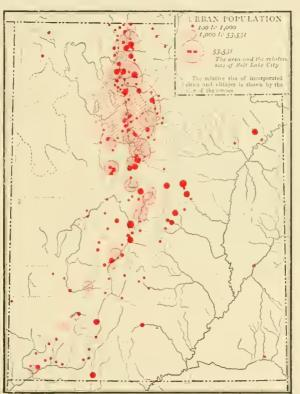


Fig. 61. The distribution of urban population in Utah, census of 1900.

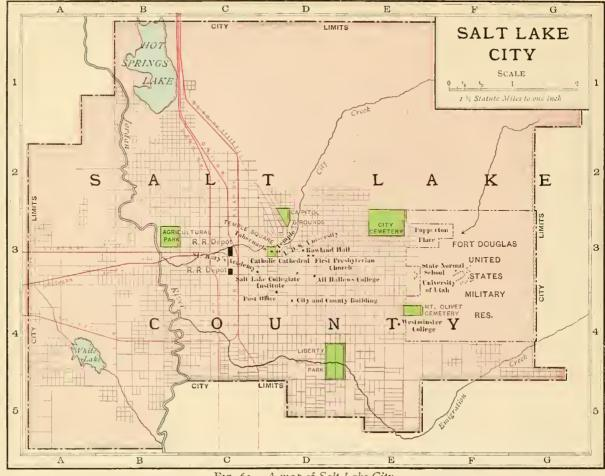


Fig. 62. A map of Salt Lake City.

towers, each rising more than fifty feet higher. The Tabernacle (Fig. 64), standing close by, is one story, its walls enclosing one room only, one hundred fifty feet wide by two hundred fifty feet long, and covered with a great arched roof. It will seat eight thousand people, and often twelve thousand people have been accommodated. It is especially noted for having one of the greatest and finest pipe organs in the world. The City and County building (Fig. 63) is occupied as the state capitol at the present time. Among other important buildings are the Catholic Cathedral, a magnificent structure now nearing completion, and the First Presbyterian Church, both on the same street as the Temple; the Salt Lake Theater, built in 1858; the Exposition building; the new Federal building (Fig. 53); the Latter-Day Saints', Holy Cross, and St. Mark's hospitals; and the University of Utah (Fig. 55). The city has two important libraries; one the public library, containing nearly fifteen thousand volumes, and the other the state law library with ten thousand volumes.

The city is well supplied with transportation facilities, half a dozen railroads either passing through the city or having their terminus there.

The government of the city consists of the mayor, a council of fifteen members, a treasurer, a recorder, an auditor, and two judges, elected for terms of two years. The appointive officers are: chief of police, fire chief, board of public works, water master, health officer, and building inspector.

Salt Lake City was founded July 24, 1847, the day the first Mormon emigrants reached the territory. Its increase in population has been



Fig. 63. The City and County building, Salt Lake City.

rapid. Thirteen years after its beginning, 1860, its population was 8,237; in 1870 it had a population of 12,854; in 1880, 20,768; in 1890, 44,843; in 1900, 53,531; and in 1907, 83,122, estimated from the school census.

Near by and to the south of Salt Lake City are Murray, Sandy, and Bingham Junction (Fig. 46), and twelve miles to the west Garfield, all busy towns with great smelters for the reduction of ores. Farther away, in the mountains to the east and to the southwest, are some of the richest mining districts of the state, and here we find a number of growing and important towns. Among these is Park City (Fig. 65), in the heart of the Wasatch, thirty miles east of and closely connected by two railroads with the capital. It is an important and prosperous city, the center of vast mining industries. To the southwest of Park City is Alta, a silver-mining camp and near



Fig. 64. The Temple and Tabernacle, Salt Lake City.

to large deposits of white granite, of which the great temple at Salt Lake City was built; and beyond that *Bingham Canyon* (Figs. 41, 42, and 43), a bustling mining town in the wonderful Bingham or West Mountain district.

In the fertile valley of the Jordan are found the flourishing towns of *Miller*, *Brinton*, *West Jordan*, *Draper*, and *Riverton*, trade centers for a rich agricultural region.

Beyond the Oquirrh Mountains, directly south of Great Salt Lake in Tooele County, lie *Toocle*, the county seat of the county, and *Grantsville*, both prosperous mining and agricultural towns.

Ogden and Other Cities and Towns of the Lake Shore Region. The chief city of this region is Ogden (Figs. 66 and 67), the county seat of



F16. 65. A general view of the Silver King Works at Park City. The city owes its prosperity largely to the adjacent mines, the Silver King being one of a number unusually rich in ore deposits.

Weber County and the second city in size and importance in the state. It is beautifully situated on the Weber River at the base of Ogden Peak, thirty-seven miles north of Salt Lake City. Ogden's splendid transportation facilities have made it a great shipping and distributing point. Its manufacturing interests are also important and include smelting works, woolen and knitting mills, flouring mills, a sugar factory, brick and tile works, canning works, and many other industries. Ogden Canyon, opening at the city limits, is noted for its picturesque scenery and for its waterfall. This waterfall supplies one of the greatest power dams in the state, and furnishes light, heat, and power for Ogden and Salt Lake City, as well as for intermediate towns. The State Industrial School, the State Institution for the Deaf, Dumb, and Blind, the Sacred Heart Academy, and the Weber Stake Academy are all located here. In the vicinity are many fine health and summer resorts. Among these are the famous Utah Hot Springs; the waters being said to equal those of Arkansas or Carlsbad. Iron, coal, lime, and salt are obtained close by.

To the north of Ogden the principal towns are North Ogden, Plain City, Willard (Fig. 68), Brigham, and Corinne; to the south Hooper, Layton, Kaysville, Farmington, Centerville, Bountiful, and Woods Cross. These towns are trade centers for rich farming, fruit-growing,

and dairying districts, and nearly all are located on main lines of railroad. Brigham, the most important of the group, is a busy place, having rolling and woolen mills and a cannery among its industrial plants. Layton is noted for its honey, and stock-raising and milling are among its industries. Kaysville has canning and other

industries. Farmington has a large cannery, a good trade in honey, and is much frequented as a summer resort. Woods Cross has a large canning factory.

Cities and Towns of the Cache Valley Region. Logan, the chief city of this fertile sec-

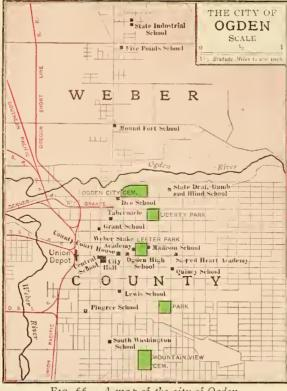


Fig. 66. A map of the city of Ogden.

tion, is the county seat of Cache County, and the third city in size in the state. It lies on the east side of Cache Valley, on the Logan River, and is an important trade and manufacturing center. Here we find sawmills, a beet-sugar factory, a brewery, knitting mills, canneries, a milk condensary, and other industrial plants. The city owns and operates the waterworks, and is lighted by electricity, the power for the plant being supplied by the Logan River. The surplus power of the electrical plant is transmitted to the mines in the Tintic district, 150 miles distant. The State Agricultural College,

Brigham Young College, the New Jersey Academy, and a Mormon temple are located here.

North of Logan are Smithfield, Richmond, and Lewiston, and to the northwest Clarkston, trade centers in a productive farming and dairying country. There is a large beet-sugar factory at Lewiston, and a milk condensary at Richmond.

To the south of Logan are Providence, with an excellent trade in small fruits, honey, and sugar beets; and Hyrum, a prosperous little city, having besides its fruit and farming interests, woolen mills and other industrial plants.




Fig. 67. Washington Avenue, Ogden.



Fig. 68. Scene in the Lake Shore Region near Willard. Wellsville, southwest of Logan, and directly west

Wellsville, southwest of Logan, and directly wes of Hyrum, has dairy and other interests.

Provo and the Neighboring Cities and Towns. Provo (Fig. 70), the county seat of Utah County, picturesquely situated on the Provo River between Utah Lake and the Wasatch Mountains, ranks fourth among the cities of the state in population. It is surrounded by a rich agricultural region and, has excellent transportation facilities; fruit is shipped from this point all over the country. A large electrical plant at the entrance to Provo Canyon supplies the city with light and power. Manufacturing (Fig. 49), merchandising, mining, fruit and stock raising, gardening, and dairying are among the occupations of the people. Provo is noted for its excellent educational advantages and has many fine

homes. Here are located the Brigham Young University, the largest school in Utah, and Proctor Academy. In the neighboring mountains are several health and pleasure resorts. A few miles northeast of the city, in the picturesque Provo Canyon, are the beautiful "Bridal Veil Falls." (Fig. 12.) About twenty-five miles to the northeast of Provo, in the Provo

Valley, are *Heber* and *Midway*, the most important places in a farming and stock-raising region. Near Heber are the noted "Hot Pots." To the northwest of Provo, and not far from the city, are the flourishing towns of *Pleasant Grove* and *American Fork*, and a little farther away, on Utah Lake, the beautiful city of *Lehi*, all thriv-



Fig. 70. A street scene in Provo. This is one of the most delightful of Utah's cities.

ing trade centers for honey, fruits, and farm products. Lehi is also a supply point for the great mining regions beyond, and is noted as having the largest bect sugar factory in the country. (Fig. 71.) Not far to the southwest of Lehi, in the Oquirrh Mountains, is Mcrcur, a mining town in the rich Camp Floyd district.

To the south of, and near Provo, we find the flourishing cities of *Springville* and *Spanish Fork*,

both with thriving manufacturing industries; and still farther on, to the southwest, the growing railroad towns of Payson, Santaquin, Goshen, and Mount Nebo, market centers for excellent farming and stock-raising districts A few miles southwest of Mount Nebo we come to the town of Eureka (Fig. 72), the busy industrial center of the great Tintic mining region.



F16. 69. Looking down into Logan from one of the upper benches, and showing how the desert may be transformed by irrigation.

Other Cities and Towns of Utah. South of the Utah Valley the country is far less denselv populated, and there we find few important cities and towns. Chief among the towns of this section, in a fine farming region. are Nephi. in Juab County.




Fig. 71. Beet-sugar factory at Lehi. This was the first sugar factory established in Utah.

and Fairview, Mt. Pleasant, Spring City, Moroni, Ephraim, and Manti, in Sanpete County. At Manti we find the second largest Mormon temple in the state, built of the white sandstone found in the vicinity. The town has manufactories and two railroads; good coal is mined near by.

Southwestward from Manti, Richfield, in a min-



Fig. 72. A view of Eureka, one of the principal towns in the great Tintic mining district.

ing and farming district, is the most important town in Sevier County, and the supply point for the Gold Mountain mining district. *Monroe*, a prosperous town in the same county, has fine mineral springs. *Marysvale*, to the southwest of that place, in Piute County, is the outlet for the Marysvale mining district; *Panguitch*, still farther south, in Garfield County, is the market and supply center for a farming and stock-raising region, as are also *Escalante* on the Escalante

River in the central part of the same county, and *Kanab*, in Kane County.

St. George, in the extreme southwestern corner of the state, the county seat of Washington County, is the chief town of that section. Northeast of that place are

Ccdar City, the seat of the Branch State Normal School, and Parowan, large towns in Iron County; while Bcaver City, farther to the north in Beaver County, is an important little city with an academy. Beyond Beaver City lies Fillmore City, the county seat of Millard County, once the capital of the state and now the trade center of a thriving farming country.

In the eastern part of the state important settlements are few in number. Here we find Coalville, in a farming, stock-raising, and coalmining district in Summit County; Vernal, a trade and market center in Uinta County; Price and Castlegate, with large mining industries (Figs. 40 and 73), in Carbon County; Moab in Grand, and Ferron and Huntington in Emery counties.



Fig. 73. Castlegate, the majestic gateway to Price River Canyon. The town near by derives its name from the gigantic pillars that guard this entrance.

III. STATISTICS AND AIDS TO TEACHERS.

Statistics of the State of Utah by Counties, from the Federal Census of 1900 and State Estimates for 1908.

					FARM PROPERTY					
COUNTY	ORGANI- ZATION	AREA	1908	ATION	INCLUDING LIVE STOCK	FARM PRODUCTS	MANU- FACTURES	COUNTY SEAT	POPUL.	ATION 1900
Beaver	1866	2,580	4,350	3,613	\$ 917,668	\$ 165,124	\$ 70,741	Beaver City	2 500	1.701
Boxelder	1866	5,436	11,000	10,000	4,420,116	710,804	192,432	Brigham	3,200	2,55
Cache	1866	1.181	21,500	18,130	0,347,995	1,083,140	676,370	Logan	9 250	5,45
Carbon	1804	1,500	0,200	5,004	450,201	04.488	100,128	Price	1,100	53
Davis		285	7,200	7,996	4,815,819	005,046	251,217	Farmington	1,200	90
Emery	1880	4.336	5,100	4,657	1,272,208	228,300	61,171	Castle Dale	500	5.5
Garfield	1882	5,103	4.150	3,400	010,604	203,820	56,214	Panguitch	1,200	58 58
Grand	1800	3,759	1,150	1,140	715.650	134,010	4,308	Moab	500	27
Iron	1866	3,284	3,645	3,546	611,606	167,136	31,610	Parowan	1.200	1,03
Juab	1866	3,300	11,285	10,082	1,501,000	315,116	216,701	Nephi	3,000	2,20
Kane	1866	4.368	1,000	1,811	706,767	152,436	10,551	Kanab	750	71
Millard		6,664	5,678	5,678	2,534,144	423,022	57,161	Fillmore City	1,000	1,03
Morgan	1866	500	2,000	2,045	014,556	166,711	33,110	Morgan	500	60
Piute	1866	744	2,000	1,054	559,275	118,998	33,110	Junction	250	2.5
Rich	1866	1,050	1,025	1,046	2,392,303	468,521	35,314	Randolph	500	8:
Salt Lake	1866	768	140,000	77,725	11,111,684	1,768,431	14,212,680	Salt Lake City		53.5
San Juan	1880	8,025	1,023	1,023	518,716	130,143	141-1-1009	Monticello	175	2313
Sanpete		1.561	17,500	16,313	6,624,738	1,000,253	337,058	Manti	3,000	2,49
Sevier	1860	1.880	0,200	8,451	2,607,218	482,747	108,576	Richfield	2,500	1.00
Summit	1866	1.937	10,600	0,430	2,502,580	447,519	120,467	Coalville	1,300	So
Tooele	1866	6,001	7,361	7,361	2,140,962	424,388	111,010	Tooele	1,200	1.20
Uinta	1880	5,100	7,500	6,458	2,044,355	381,300	101,611	Vernal	1,200	66
Utah	1866	2,123	37,000	32,456	8,888,000	1,725,130	1,654,817	Provo	7,500	6,15
Wasatch		4.147	5.001	4.736	1,625,100	275,147	63,775	Heber.	2,000	1,53
Washington		2,457	5,070	4,612	1,088,900	233,142	39,148	St. George	1,700	1,60
Wayne	1892	2,372	2,000	1,007	541.479	122,172	17,435	Loa	550	44
Weber	1866	544	43,000	25,239	5,231,004	1,070,020	2,421,070		36,000	10,31
Uinta Valley and		344	73,000	-31-39	31-311-94	2,-,01920	-14019	000000000000000000000000000000000000000	30,000	10,31
Uncomphagre Ind. Res.					963,230	47,065				

Population of the Leading Cities and Towns of Utah at each Federal Census from 1860 to 1900, and State Estimates for 1908.

			-			
CITIES AND TOWNS	1008	1000	1800	1880	1870	1860
		, ,				
Salt Lake City	83,100		44 8 4 2	20 268	12,854	8 20
Ogden		16,313		0,069		1,46
Logan	0,200	5,451		3,396		140,
Provo	7,500	6,185		3:432	2,384	
Springville	3,800	3,422			1,661	
Eureka	3,500	3,085		122		
Spanish Fork	3,300	2,735	2,214	2,304	1,450	760
Park City	3,200	3,759		1,542		
Brigham	3,200	2,859		1,877	1,315	973
Payson	3,200	2,636		1,788	1,436	
Mt. Pleasant	3,200	2,372	2,254	2,004	1,346	
American Fork	3,000	2,732		1,200		
Lehi	3,000	2,719		1,400		
Manti	3,000	2,408	1,950	1,748	1,230	QI,
Nephi	3,000	2,208	2,034	1,797	1,286	
Murray Pleasant Grove	2,000	2,460	1,026	1,775	930	
Ephraim	2,500	2,086	1,020	1,608	1,167	
Richfield	2,500	1,969	1,531	1,107		
Beaver City	2,500	1,701		1,732	1,207	78
Bountiful	2,500	1.442		τ,676		
Hyrum	2,000	1,652		1,234	708	
Heber	2,000	1,534	1,538	1,201	658	
Bingham Canyon	2,000					
Garfield	2,000					
St. George	1,700	1,600				
Cedar City	1,700	1,425		691		
Kaysville	1,050	1.708				
Smithfield	1,000	1,494	1,080	1,177		
Spring City	1,500	1,135	1,044	989	623	
Miller	1,500					
West Jordan	1,300	1,224	058	838	633	
Hooper	1,300	11554	950			
Lewiston	1,300					
North Ogden	1,300					
Fairview	1,300	1,110	844	863	5.34	
Coalville	1,200	1,252				
Tooele	1,200	1,200		918		
Parowan	1,200	1,039		957		
Farmington	1,200	968		1,073	976	
Panguitch	1,200	883				
Providence	1,200	877				

Population of the Leading Cities and Towns Continued.

CITIES AND TOWNS	1908	1900	1890	1880	1870	1860
Vernal	1.200	664				
Price	001,1	530	209			
Grantsville		1,058		1,007		
Fillmore City		1,037		987	005	
Sandy	1,000	1,030		0.0		
Wellsville	1,000			1.103		
Santaquin	1,000					

Population of Utah at Each Federal Census from 1850 to 1900.

YEARS	RANK OF STATE	TOTAL POPULATION	INCREASE IN TEN YEARS	PER CENT OF INCREASE	OENSITY PER SQ. MILE
1850. 1800. 1870. 1880. 1890.	37 39 39 40	11,380 40,273 86,786 143,903 207,005 276,740	28.893 46.513 57.177 63.042 67.047	253 0 115.5 05 0 44 4 32 2	0.1 0.2 1.1 1.8 2.6 3.4

State or Country of Birth of Population of Utah, 1900.

		A	, -
STATE	NUMBER	COUNTRY	NUMBER
Native to state.	181,886	England	18,870
Illinois	3,870	Denmark	9.132
lowa	3,035	Sweden	7.025
New York	3.032	Scotland	3,143
Ohio	2,525	Germany	2,300
Pennsylvania.	2,510	Wales	2,141
Missouri	2,208	Norway	2,128
Colorado	2,131	Ireland	1,510
Idaho	1.805	Switzerland	1,400
Nebraska	1.432	Canada	1,331
Indiana	1,340	Italy	1,002
Wyoming	1,240	Finland	734
California	1.151	China	544
All other states and	1		
territories	. 14.708	Other countries	
Total native born	. 222,972	Total foreign born	53.777

Total Production of Principal Minerals from January, 1880, to December 31, 1005.

1860, 10 2000, 10 1903.							
YEARS	GOLD	SILVER	LEAD	COPPER	AGGREGATE		
1880	5 165,773	\$ 4,020,501	\$ 786,005	\$	\$ 4.981,330		
1881	144,317	5,503,762	1,101,050		6,749,129		
1882	186,836	6,114,874	1,771,780	75:735	8,149,231		
r883	144.503	4.984.939	1,747,326		6,876,768		
1884	114.305	0,123,047	1,140,852	0,337	7,393,541		
1885	184,025	0,211,506	1,222,172		7,617,793		
1886	218,626	5,800,837	1,414,898	144,453	7,638,814		
1887	235,360	5,976,884	1,308,538	124,566	7,645,357		
1888		5,787,527	1,203,313	288,681	7,506,544		
1880	510,233	0,656,240	1,468,246	200,070	8,846,807		
1 Soc	600,700	8,402,200	2,008,700	70.536	11,307,211		
1801	7.47,427	8,750,206	2,057,405	100,083	12,205,111		
1802	780,221	7,792,388	2,505,720	91,130	11,178,450		
1803	1,117,668	5,233,065	1,542,135	69,060	7,062,828		
1804	1,106,346	4,193,674	805.124	53,308	6,308,452		
1805	1,352,100	5,366,032	1,486,427	151,532	8,350,181		
1806	1,040,830	5,843,868	1,358,456	267,130	0.410,203		
1807	1,063,252	4,522,058	1,818,607	313,677	8,317,594		
1898	2,108,283	4,403,854	2,348,998	420,691	9,347,826		
1899	3,581,408	4,612,351	2,701,869	1,246,000	12,141,028		
1900,	4,203,414	6,248,610	3;122,803	2.514.597	16,149,484		
1001	3,045,303	6,801,816	3,210,907	3,750,247	17.708,333		
1902	4,007,180	7,915,338	5,314,008	3,154,520	20,391,145		
1903	4,004,660	10,480,681	4.708,929	4,450,152	24.553.422		
1004	5.688,714	7,494.715	5,169,291	6,370,132	24,731,862		
1905	5,140,787	6,648,200	4.897 532	9,329,600	20,025,119		

Coal Mined in Principal Coal-bearing Counties, State Bureau of Statistics.

COUNTY	1902	1903	1004	1905
Carbon Summit Sanpete	1,526,387 49,841 7,001	1,500,027 64,411 10,450	1,416,623 61,320 7,733	74,900 4,202
EmeryUinta	1,700	13,290	1,200	3,500
Other small mines	53,000	1,000 64,750	3,5?0	63,550

Value of Live Stock in Utah, Federal Census of 1900 and State Bureau of Statistics, 1907 (Estimated).

LIVE STOCK	RANK OF STATE	1900	1907 (ESTIMATED)
All domestic animals		\$21,175,867	\$29,344.376
Cattle	42	7,152,844	9,322,176
Horses and mules		3,455,163	6,447,320
Hogs	4.2	203,115	524,880
Poultry	45	262,503	600,000
Bees	27	111,452	350,000

Value of Agricultural Products of Utah, Federal Census of 1900 and State Bureau of Statistics, 1907.

CROPS	RANK OF STATE	1 900	(ESTIMATED)
All crops	44	\$8,229,660	\$17.193.872
All cereals	39	2,380,789	
All yegetables	42	1,250,713	
All fruits	34	308,323	
Hay and forage	34	3,862,820	8,603,252
Wheat	28	1,575,064	3,557,943
Oats	35	553,847	1,657,052
Corn	44	121,872	231,000
Barley	22	121,826	315,632
Potatoes	3.4	487,816	087,210
Sugar beets	3	365,782	2,160,000
Clover seed	0	127,001	
Nursery and orchard products		385,873	041,500
Small fruits and grapes	32	145,225	184,000
Wool	4	2,599,638	4,300,000
Dairy products	41	1,522,032	4,300,000
Eggs	45	424,628	
Honey and wax	26	04,364	350,000
Sorghum		12,003	
Vocatables (Miss.)	2.4		
Vegetables (Misc.)	4.2	362.782	470,067

Some Farm Statistics of Utah, State Census, 1905.

COUNTY	NUMBER FARMS	TOTAL ACREAGE	AVERAGE SIZE (ACRES)	UNDER FENCE	UNDER CULTI- VATION
Beaver	374	24,283	64 0	21,013	11,039
Boxelder	1,222	164,803	134 0	138,240	61.073
Cache	1,741	240,655	143.3	206,977	105,056
Carbon	240	25,522	106.3	10.005	6,554
Davis	897	72,734	81 0	06,128	35.357
Emery	568	52,580	02.7	31,000	18,580
Garfield	415	37.382	00.1	26,413	9,592
Grand	120	16,744	139 5	8,614	3,579
Iron	382	17.148	44 9	13,020	8,243
Juab	512	38,417	75.0	30,134	13.571
Kane	161	14.852	89 8	13,817	5,000
Millard	478	53.783	112 5	50,113	19.333
Morgan	287	24.113	84 0	19,312	7,739
Piute	213	25,167	108 0	21,120	8,691
Rich	308	128,728	417.9	79,888	11,148
Salt Lake	4,739	149,635	31.5	115,000	57,138
San Juan	775	6,965	92.8	5,000	2,584
Sanpete	1,482	128,688	86-8	93,180	50,813
Sevier	772	55,008	71 3	45,536	29,816
Summit	722	65,583	90.8	34,513	31,955
Tooele	497	61,479	123 7	52,190	16,270
Uinta	495	38,015	93 8	34.971	14,065
Utah	2,628	151,160	57 5	133,215	80,206
Wasatch	560	22,783	40.0	20,184	14.825
Washington.	344	9,288	27 0	8,208	6,058
Wayne	212	10,040	75.7	10.788	6,906
Weber	1,408	05,280	67.6	78,856	42,413

Forest Reserves.

NAME LOCATION	ACRES
AquariusGarfield and Wayne	639,000
Bear RiverCache and Rich	267,920
Beaver Beaver, Piute and Sevier.	261,593
Dixie Washington	465,920
Fillmore Millard, Juab, and Sevier.	399,600
Fish Lake Sevier and Wayne	288,800
GlenwoodSevier and Piute	
GrantsvilleTooele	68,960
La Sal San Juan and Grand	128,960
Manti Utah, Carbon, Sanpete,	
Emery	
Monticello San Juan	214,270
PaysonJuab, Utah, and Sanpete.	
Raft RiverBoxelder	
Salt Lake Salt Lake	
Sevier	
Uinta	
VernonTooele	
WasatchSalt Lake and Utah	
Total	7.119,472

Elevations of the Principal Places in Utah.

Dictations of the		
ALTI		
Agassiz, Mount	12.	450
American Fork	. 4	,563
Bear River	4	498
Beaver City	5	970
Beaver, Mount		
Bingham Canyon		862
Blue Gate Plateau 6,800 to		
Brigham	4	305
Camp Douglas	5	024
Cottonwood		550
Deseret		600
Deseret, Mount Emmons Peak, Uinta Mts.	II.	047
Emmons Peak, Uinta Mts.	13	,624
Ephraim		543
Eureka		,464
Ft. Duchesne		941
Gilbert Peak		
Goshen		542
Grass Valley 6,200 to		500
Great Salt Lake		,218
Green River		080
Gunnison		215
Gunnison Plateau 7,000 to		800
Heber		559
Horeb, Mount		831
Hot Springs Salt Lake Co.	. 4	210
Indian Head, Tavaputs		
Plateau		810
Juab Valley5,000 to		
Kanab		925
Lee Springs, Fremont Pass		883
Lehi	4.	550

ALTITUDES	ALTITUDES
Agassiz, Mount12,450	Manti 5,530
American Fork4,563	Markagunt 8,000 to 11,000
Bear River 4,498	Marysvale
Beaver City 5,970	Marysvale Peak10,350
Beaver, Mount12,085	Moraine Valley 9,000 to 10,000
Bingham Canyon 5,862	Mountain Meadow 5,741
Blue Gate Plateau 6,800 to 7,300	Mount Nebo
Brigham 4 305	Nephi 5,119
Camp Douglas 5,024	Ogden
Cottonwood 4,550	Ogden Peak 9.592
Deseret 4,600	Panguitch 6,550
Deseret, Mount	Park City 6,070
Emmons Peak, Uinta Mts. 13,624	Parowan Valley 5,000 to 6,200
Ephraim 5,543	Peale, Mount, La Sal Mts. 13,080
Eureka 6,464	Pleasant Valley, 7,500 to 8,200
Ft. Duchesne 4.941	Provo 4,512
Gilbert Peak	Provo Peak, Wasatch Mts. 11,000
Goshen 4.542	Round Lake Valley. 5,500 to 6,000
Grass Valley6,200 to 7,500	Salt Lake City 4.366
Great Salt Lake 4.218	San Pitch Valley 5,200 to 6,200
Green River 4,080	Sevier 5.542
Gunnison 5 215	Sevier Plateau 9,000 to 10,000
Gunnison Plateau 7,000 to 9,800	Silver City 6,112
Heber 5.559	Spanish Fork 4,570
Horeb, Mount 7.831	Summit
Hot Springs Salt Lake Co 4,219	Tooele
Indian Head, Tavaputs	Uinta Valley 4,700 to 6,000
Juab Valley5,000 to 6,000	Utah Valley 4,700 to 5,200
Kanab 4,025	Wasatch Peak
Lee Springs, Fremont Pass 6,883	Wasatch Plateau 8,000 to 11,000
Lehi	Waas Mountain12,310
Logan	Wilson Peak 13,300
Logan Peak10,004	Yampa Plateau6,000 to 7,000
20600 2 0000000000000000000000000000000	

Irrigation in Utah in 1902, Government Report.

SOURCE OF WATER SUPPPLY	NUMBER OF IRRIGATED FARMS	NUMBER OF ACRES IRRIGATED	COST OF IRRIGATION SYSTEMS	LENGTH OF MAIN CANALA AND DITCHES, IN MILES
All sources	21,684	713,621	\$7,303,607	3,891
and tributaries. Sevier River and tribu-	0,220	174,334	1,751,380	761
Bear River and tribu-	3,324	127,770	700,007	751
taries. Weber River and tribu-	2,008	135.572	2,343,236	466
taries. Colorado River and trib-	2,600	78,302	782,813	416
utaries, exclusive of				- 0.0
Green River and tribu-	1,453	37+335	445.750	388
taries	2.308	53,595 76,800	507,324 427,207	393 501
Snake River tributaries Springs and wells	85	4,122 25,701	21,060	28 187

The Leading Manufacturing Cities of Utah and Some Facts Concerning their Industries, Federal Census of 1900 and Bulletin 37, 1905.*

CITY	YEAR	OF	NUMBER OF WAGE EARNERS	OF WAGES	VALUE OF PRODUCT
Salt Lake City,	11905	102	2,776	\$1,703,841	
Ogden	11005	64	1,083	758,204	2.007.057
Lehi	1000	16	7.3	472,100 103,804	/ -
Provo. Logan.	1000	57 63	264 181	105.4081	431.120 375.055
BrighamSpringville	1000	3.3 1.7	7.4 1.4	27,700 6,360	172 101 05.482
Park City	1900	22	24	13,351	72.172

^{*} Statistics for 1005 include only factory products; for previous census all products.

Some of the Leading Industries of Utah and the Value of their Products, from the Federal Census of 1900 and Census Bulletin 37, 1005.*

INDUSTRY	YEAR	NUMBER OF PLANTS	CAPITAL	NUMBER OF WAGE EARNERS	AMOUNT OF WAGES PAID	COST OF MATERIAL	VALUE OF PRODUCT
otal for state	1 1905	606	\$26,004,011	8.052	\$5,157,400	\$24.939.827	\$38,926,46.
	1 1000	1,400	14,650,948	0,015	3,388,370	12,853,054	21,150 18,
melting and refining copper	1 1005	5	3,584,788	1.416	1,016,052	5,133,990	8,408,050
Name	1 1000	121	1111				
louring and grist-mill products	1 1005	63	1,212,430	150	01,461	2,043,054	2.425.70
ars and general shop construction and repairs by	1 1000	80	1,101,885	167	82,070	1.401,810	1,829,840
steam railroad companies	1 1000	7	522,140 406,140	008	964,391	826,678	1.886.651
rinting and publishing		101	1,040,407	510	630,076	604.907	1,300,501
triting and paonstring	1000	80	822,874	548	355,257 287,563	311.708	1,466,540
Beet sugar	1 1005	4	022,074	340	207,503	203.328	770.82.
	1 1000	3	1,780,370	107	128,800	501,003	1,037,359
Confectionery		1 2	401,170	335	102,000	058,032	1,004,501
	1 1000	2.1	154.503	163	57,357	224.307	440.04
Butter and cheese.	1 1005	40	406,480	98	55-115	780.377	063.811
	1 1000	5.7	260,247	150	63,135	550,006	713.886
anning and preserving fruits and vegetables.	1 1 1 0 0 5	18	927,862	300	00,300	500,176	801.058
	1000	8	304,258	141	37,565	211.279	300,340
laughtering and meat packing	1005	3	147,664	3.1	20,050	513:543	653,314
v v. 41	1000		83,002	34	14.978	201,477	343,444
Ialt liquors		6	897,896	1.34	02.557	176,138	636,688
171 1 1	1 1000	7	613,002	80	53.751	120,005	432,835
Voolens and knit goods	1 1005	1.2	646,207	455	137.405	337.242	504.732
oundry and machine-shop products	/ 1900	Į I	507.531	285	01,280	140,012	288,700
oundry and machine-shop products	1 1005	2.1	450.037	277	108,014	248,203	587.484
Bread and other bakery products	1000	15	210,394	153	01,076	63.749	217,302
read and other bakery products,,	1 1005	28	353.018	101	00.133	280,845	541.655
rick and tile	1 1005	30	200,862 438,476	107	40,041 172,508	142,149	201,313
THE WING SHOTE	1 1000	40	171,357	240	80,245	32,666	345,800 186,440
obacco, cigars, and cigarets	1 1005	27	106,388	140	108,533	110,722	207.018
	1 1000	15	46,123	68	38,400	40,028	124.487
alt	1 1005	5	612,670	68	43,027	51,362	230.007

^{*} Statistics for 1905 include only factory products; for previous census all products.

The Principal Items of Utah's Wealth, United States Bureau of Statistics, 1900-1904, and Estimates of Local Bureau, 1906-1907.*

	1900	1904	1906	1907
(a) REAL PROPERTY And Improvements. Live Stock. Farm Implements and Machinery	\$220,413,837	\$258,595,674	\$273,186,502	\$280,482,052
	22,262,400	20.435,227	26,043,123	32,854,376
	2,922,550	3,598,244	3,036,001	4,105,013
Machinery, Tools, and Implements	5,217,208	\$,470,645	10,007.319	1_ 910.057
	5,088,235	6,331,183	6,502.657	6 588.394
	66,521,000	90,325,000	92,727,000	108.175.000
	14,101,485	17,732,895	10,503.600	20 488.957
	66,130,200	82,270,747	90,349.975	94 485 580
Total	\$412,056,005	\$487.768,015	\$544,011,757	\$557,802,538

⁽a) Exclusive of railroad and other property, which in certain states is classed as "Real," but in the Census estimate wealth is reterred to

⁽a) Exclusive of railroad and other property, which in certain states is classed as Real, but in the census estimate wealth is feeded to as "personal and other."

(b) Including telegraph and telephone systems, electric light and power stations, Pullman and private cars, and canals.

(c) Including products of agriculture, manufactures and mining; imported merchandise, clothing and personal adornments, furnit re, carriages, and other kindred property.

(*) It may be noted that in the estimated value of live stock in 1006 as presented by the Department of Commerce and Labor there is a marked falling off from 1900, a decrease not borne out by data collected by the local bureau.

SUGGESTIVE QUESTIONS TO ACCOMPANY THE GEOGRAPHY OF UTAH

Size and Location. (1) In what part of the United States is Utah? By what states is it bounded? (2) How far is it from the Atlantic seaboard; from the Pacific? (3) When was Utah larger than it now is? Mention the states that have been given some of its original territory. (Use Fig. 4 to answer this question.) (4) What meridians and parallels form its present boundary? What is Utah's length and breadth in miles? (5) How does it compare in size with Colorado, Wyoming, New York; with New England; with Great Britain?

Surface. (1) What is a mountain? a plateau? a valley? a canyon? Do you find all these natural features in Utah? (See Fig. 3.) (2) How do the Great Wasatch Mountains divide Utah? Locate and describe them. What lies to the east of them? What to the west?

(3) How high is the plateau region? What great mountain system in the United States has a lower average altitude? What mountain groups rise above the plateau? (4) What large river in the southeastern part of the state is formed by what two other rivers? What world-famous canyon is made by this river? (5) Locate and describe the Uinta Mountains. (6) Where is the Great Basin? Describe it. (7) What kind of mountains do you find in it? Describe a block mountain. Define an uplift, a fault. (8) Name some of the highest peaks in Utah. (9) Find out what a glacier is. (10) How do we know that glaciers once covered the mountains and plateaus of Utah? (Study Fig. 8.)

Geology, Soils, Drainage. (1) Can you define erosion? weathering? detritus? and tell how they affect the surface of a country? (2) What is the cause of so many canvons and steep valleys in Utah? (Study Figs. o. 10. 11, 12.) (3) Were there ever any volcanoes in Utah? (4) Was the surface of Utah always as elevated as it now is? What once occupied its entire area? (5) How was coal formed during the early period of uplift? (6) Have rivers had an important part in forming the surface of Utah? (7) Describe the soils of Utah and tell how they were formed. (8) What is meant by drainage? How is the drainage of Utah divided? (9) How is the plateau section drained, and what is peculiar about the drainage of the Great Basin? (10) Can you describe some special feature of the streams in southeastern Utah? (11) Give an account of the great fresh water lake that once occupied a large part of the Great Basin. How did a part of it become the Great American Desert, and why are two of the three small lakes remaining on its floor so salt? What are these lakes? (12) Describe the peculiarities of Great Salt Lake. (Study Figs. 17 and 48.) (13) Name the principal rivers in Utah and tell into what they flow. (14) What kind of rivers affords Utah fine water power? (Study Fig. 12.) What is meant by water power?

Climate. (1) Why is the climate of Utah dry and its annual rainfall small? How does Utah's rainfall compare with that of the whole country? of the Mississippi

Valley? of the northern and southern Pacific coasts? (3) In what part of the state is the rainfall heaviest? where lightest? (See Fig. 20.) (In Fig. 19 you will find the record for the state.) (4) What can you say of the temperature of your state? What is its range? (Study the isotherms on Fig. 22.) (5) Tell how altitude affects both rainfall and temperature.

Plants and Animals. (1) Why is the vegetation of Utah varied, and why is it small in quantity though great in variety? (2) Mention the principal plants that grow in the arid or desert regions. How does irrigation affect vegetation? (3) Where are the forested areas? What can you say of the lumber supply in your state? How does it compare with that of Washington, Wisconsin, Maine, or the great Appalachian region? (4) What are forest reserves? How are they maintained? (5) Why is it necessary to have forest reserves? (Consult Figs. 2 and 23); (also the table on page 40). (6) Name the most valuable timber trees in your state.

History and Growth. (1) Who was the first white man to visit Utah? What famous explorer made it known to the world? (2) When and by whom was Utah first settled? What was their object in going there? Who was their leader? (3) What was the name first given to Utah? When was it admitted as a state? (4) What first attracted other settlers? When and where were gold and silver first discovered?

Irrigation. (1) Describe irrigation. When is it necessary in agriculture? (2) Why were the Mormons compelled to make use of it? (3) How many acres in Utah are now irrigated? How many miles of irrigating canals are there? (Consult Figs. 25, 27, and 35 and table on page 40.)

Agriculture. (1) Why is agriculture the chief occupation of the people of Utah? (2) What two methods of farming are pursued? (3) What are the advantages of irrigation, especially in growing fruit and sugar beets? (See Figs. 26, 33, and 35 in illustration.) How does Utah rank in the last-mentioned product? (4) Describe dry or arid farming. (5) Mention some of the principal farm products of Utah. (See table on page 40.) (6) What is an "agricultural experiment station"?

Stock Raising. (1) Why is stock raising an important feature in the agriculture of Utah? What natural conditions make it especially fine for sheep raising? (2) How does Utah rank among other states as a producer of wool? Can you mention any states that raise more? What connection has this industry with Utah manufactures? (Consult Fig. 49.) (3) What farm animals rank next to the sheep in importance? (4) Where are the dairying interests chiefly located? What do you know about bees and honey in your state? (In answering the questions concerning live stock consult Fig. 36 and table on page 40.)

Minerals and Mining. (1) Why is mining the greatest source of Utah's wealth? Tell something about its

enormous ore deposits. (In Fig. 30 you will learn in what parts of the state the different minerals are located.) (2) What are the "precious metals"? How does Utah rank among other states in their production? (3) How is mining usually carried on? How is the metal separated from the ore? (In Figs. 41, 42, 44, 45, and 46 you will find several mining processes indicated. Consult Fig. 13 for the value of the principal minerals and page 40 for the value of the total production for twenty -five years.) (4) What is the extent of the iron and coal deposits? What will be their chief value to the state? (Consult Fig. 30 and table on page 10.) (5) Where are gilsonite and elaterite found? For what are they used? (6) Name some other mineral products of your state. What large industry depends on clay? (7) Mention some kinds of building stones found in your state. Of what is the temple at Salt Lake City built?

Manufactures. (1) Why did the people of Utah early start manufacturing industries? Have these industries increased rapidly? (Fig. 47 shows you the rate of progress made.) (2) How many persons and what per cent of the population are engaged in these industries? (See Fig. 29.) (3) What two resources of the state make extensive manufacturing possible? (4) Name some of the chief industries of your state. (5) What are the leading manufacturing cities? (Consult tables on page 41.)

Transportation and Trade. (1) What is meant by transportation? How many kinds of transportation can you mention? Upon what kind is Utah wholly dependent? (2) What was the condition of Utah before the railroads were built? What have they done for the state? (3) What manufactured articles are shipped over the railroads? Learn all you can about railroad construction. (Figs. 51 and 52 show two of its difficult features.)

Government. (1) Can you tell how many kinds of government there are? What kind is discussed in this book? (2) Into how many departments is the state government divided? Name them. How is Utah

represented in the general government ⁵ 3. Find out how the expenses of government are provided for, and what is meant by "assessed valuation of property."

State Institutions and Education. (1) Name the three classes into which the public institutions in your state are divided. (2) Mention some features of the public school system. (3) Are schools of mines and agriculture of much benefit in Utah? Why? (4) Name the leading private schools in your state. Also the leading state schools. (Consult Fig. 56.)

Population. (1) How many people live in Utah? How many lived there fifty years ago? What part contains most of the people? Why? (See Fig. 61.) (2) How does Utah rank in population among the states of the Union? (3) What is meant by density of population? What is the density of Utah? How does it compare with Massachusetts, New Jersey, California, and Nevada? (4) How many of its inhabitants were born in foreign countries. How many are native to the state? (Use Figs. 58, 59, and 60 in answering these questions.)

Cities and Towns. (1) In what parts of the state do you find most of the cities and towns? Why? (Consult the population map, Fig. 61.) Why are there more small towns in Utah in proportion than large ones? Why are these towns generally market and trade centers? (2) Name the principal cities of Utah and locate them. (3) Why is Salt Lake City the metropolis of the state? Name some of its interesting features, and describe its situation. What is its importance as a manufacturing city? (4) What rank does Ogden hold in the state? To what does it chiefly owe its importance? What of its manufactures; its schools? (5) Tell something about its great electrical plants. Mention other cities in the state that have large electrical plants. (6) Give some distinguishing feature of Logan, Provo, Park City, Lehi, Bingham Canyon, Eureka, and St. George. (7) Name and locate the chief mining and market towns in the state. (8) What city was once the capital of the state?

SUGGESTIONS FOR COLLATERAL READING

Bancroft, History of Utah.

Dutton, Physical Geology of Grand Canyon District (Geol. Survey Ann. 2).

Fremont, Memoirs of My Life, including Five Journeys of Western Exploration.

Gannett, Dictionary of Altitudes (Geol. Survey).

Gazetteer of Utah (Geol. Survey, Bulletin 166).
Gilbert, Geology of Henry Mountains; High Plateaus
of Utah.

History of Lake Bonneville (Geol. Survey, Ann. 2, Mar.)

Nichols, Mineral Resources of Utah (Pittsburg, 1872). Powell, Exploration of the Colorado River of the West and its Tributaries. Powell, The Arid Lands.

Russell, History of Lake Lahontan.

State Bureau of Statistics, Report, 1905.

Tullidge, Flora of Utah, in Western Galaxy.

History of Salt Lake City

United States Geological Survey

Geographical Positions in Utah (Ann. 21).

Irrigation in Utah (Bulletin 140).

Lumber Industry (Ann. 19)

Mineral Resources, 1906

United States Reports of the Bureau of Ethnology.

Reports on Internal Commerce.

Whitney, History of Utah.

The Making of a State.

THE INDEX

The figures inclosed in parentheses refer to illustrations, all other figures refer to pages; heavier type is used for the more important references.

Abajo Mountains, 10. Admitted into Union, 10.
Agricultural College, 31: (Fig. 54), Agricultural experiment stations. Agriculture, 20-22; occupation (Fig. 29), 21. Aids for teachers, 39-43. Aids for teachers, 39-43.
Alfalfa or luceru, 22; field of (Fig. 32), 22.
Alta, 35.
American Fork, 37.
Animals, 18.
Antelope Island, 18.
Aquarius Plateau, 11.
Area, original, map (Fig. 4), 10.
Arid farming, 21; view of (Fig. 32), 323 Asphalt, 26. Basin Ranges, 10. Bear River, 15.
Bear River Canvon (Fig. 25), 20. Bear River Canyon (Fig. 25), 20.
Beaver City, 38.
Beet sugar industry, 27; factories, 27, 28; crusher (Fig. 50), 28; factory at Lehi (Fig. 71), 38. Bibliography, 43.
Bingham Canyon, 19, 35; scenes in (Fig. 41), 25, and (Figs. 42 and 45), 26. Bingham Junction, 25, 35; smelter at (Fig. 46), 27.

Block Mountains, 10, 11, Bountiful, 36. Brigham City, 36. Brigham Young, 18. Brighton, 35. Brinton, 35. Buckskin Mountains (Fig. 11), 13. Building Stone, 26, 27.

Cache Valley, 11, 15, 36. Cache Valley, 11, 15, 36.

Castlegate, 38; coal mines and coke ovens (Fig. 40), 25, view near (Fig. 73), 38.

Cattle, 23; grazing (Fig. 38), 24.

Cedar City, 24, 38.

Cement, 26; (Fig. 44), 26.

Clarkston, 36. Clay, 27. Climate, 16, 17. Coal, 19, 24, 25; coal mining (Fig. Coal Creek, 24. Coalville, 38. Collateral Reading, 43. Colorado Canyon, 10. Colorado Canyon, 10. Colorado River, 10, 13. Copper and lead, 25. Copper smelting, 27. Corinne, 36. Cotton, 22.

Dairying, 23.
Desert, Great American, The, 14, 15, 21. Detritus, 13, 14, 15. Distribution of cities and towns, 33. Drainage, 13-15. Draper, 35, Dry farming, 21, Duchesne River, 13.

Education, 30-32. Educational institutions, Agricultural College (Fig. 54), 30; Latter Day Saints University (Fig. 57), 32; State University (Fig. 55), 30. Educational institutions, leading, 31; map (Fig. 56), 31. Elaterite, 26. Elevations, 40. Emmons Peak, 11. Ensign Peak, 18. Erosion, 12; (Figs. 8 and 9), 12. Erosion, 12; (Fig. 1), 13. (Fig. 11), 13. Escalante, 38. Escalante River, 13. Eureka, 37; view of (Fig. 72), 38. Evaporation, 15, 16, 17.

Exploration, 18; map (Fig. 24), 10. Farm products, 22; statistics, 40. Farmington, 36. Ferron, 38. Fillmore City, 38. First settlers, 18, 19. Forested areas, 17.
Forested areas, 17.
Forest reserves,
(Fig. 23), 18; 40.
Fort Douglas, 31.
Fremont River, 13. 17. 23; map Frisco, 25.
Fruit, 22: orchard (Fig. 35), 23. Fruit crop, 22.

Garfield, 25, 27, 35. Geology, 12. Glacial Lakes, 12; (Fig. 16), 14. Glaciers, 12. Gilbert Peak, 11. Gilsonite, 26. Goshen, 37. Government, 29, 30. Grand River, 13; scene on (Fig. 13. Grantsville, 35. Grazing, 23, 24. Great Basin, The, 10; drainage of, 13.

Great Salt Lake, 15-17, 18, 20, 28; pleasure resort on (Fig. 17), 15; railroad cut-off, 28; salt piles (Fig. 48), 27; view of (Fig. 1, 7.) Green River, 13; scene on (Fig. 15), 14. Gypsum, 26.

Hay, 22; map (Fig. 28), 21. Heber, 37. Henry Mountains, 10. Henrys Fork River, 13. Henrys Fork River, 13.

History, 18, 10; explorations, map

(Fig. 24), 10.

Honey, 23.

Hooper, 36.

Horses, 23.

Horticulture, 22.

"Hot Pots," 37.

Huntington, 38.

Immigration, 32. Iudian Reservations, map (Fig. Industrial growth, 10. Industrial growth, 19.
Iron, 25, 27 (Fig. 30), 25.
Irrigated farms, 20; statistics, 41.
Irrigating cauals, 19; Bear River
irrigation canal (Fig. 25), 20.
Irrigation, 19, 20; field of sugar
beets (Fig. 27), 20; fruit orchard (Fig. 35), 23; irrigated
peach orchard (Fig. 26), 20.

Jordan River, 15. Joshua tree, 17.

Hyrum, 36.

Kaysville, 36. Lake Bonneville, 14, 15. Lake Lucie (Fig. 16), 14. Lake Sevier, 15. La Sal Mountains, 10. Layton, 36. Layton, 36. Lead, 25. Lehi, 27, 31, 37; beet sugar fac-tory (Fig. 71), 38. Lewiston, 27, 36. Limestone, 27. Little Cottonwood Cauyon, 14 Live stock, 22-24; statistics, 40. Logan, 27, 36; Agricultural College (Fig. 54), 30; looking down into (Fig. 69), 37. Logan River, 36. Lumber, 17 Manti, 27, 38. Manufactures, 27, 28; (Fig. 47), statistics, 41. Marble, 27.

Marysvale, 38. Mercur, 25, 37. Mexican onyx, 27. Midway, 37. Milford, 25. Miller, 35.

Miller, 35.

Minerals and mining, 24-27;

mineral map (Fig. 39), 25;

value of (Fig. 43), 26; production, 40.

Mining, 24, 25, 28; Bingham district, 25; (Fig. 41), 25; (Figs. 42 and 45), 26; coal mines, Castlegate (Fig. 40), 25; Park City district, 25; Silver King mine (Fig. 65), 35; Tintic district, 25; Eureka (Fig. 72), 38.

Moab, 38. tion 40 Monroe, 38. Mormon immigration, 18. Mormon immigration Mormons, 18, 19, 20. Moroni, 38. Mount Lovenia, 12. Mount Nebo, 37. Mt. Pleasant, 38.

Natural bridge (Fig. 5), 11. Nephi, 26, 38. North Ogden, 36.

Murray, 25, 35.

Occupatious (Fig. 20), 21.
Ogden, 25, 20, 28, 30, 31,35, 36;
map of (Fig. 66), 36; Washington Avenue (Fig. 67), 36.
Ogden Canyon, 35.
Ogden Peak, 35.
Old Jordan mine, 19.
Oquirrh Mountaius, 33, 35, 37. Ore deposits, 19.

Panguitch, 38. Paria River, 13. Park City, 35; (Fig. 65), 35. Parowan, 38. Payson, 37. Physical map (Fig. 6), 11. Playsical map (Fig. 97).
Plain City, 36.
Plaints and Animals, 17, 18.
Pleasant Grove, 37.
Political map (Fig. 2), 8, 9.
Population, 32; density of (Fig. 58), 32; foreign-born, 32; (Fig. 60), 32; native-born, 32; (Fig. 59), 32; statistics, 30; urban distribution of, map 59), 32; statistics, 39; urban population, distribution of, map (Fig. 61), 33. Population of Salt Lake City, 35.

Population of Sair Lake Cryy, 23. Price, 38. Price River, 13; scene Price River Canyon (Fig. 73), 38. Promontory Point, 28. Providence, 36.
Provo, 14, 27, 37; scene in (Fig. 70), 37; woolen mills (Fig. 40).

Provo Canyou, 37. Provo River, 15, 37. Provo Valley, 15, 37; Bridal Veil

Falls (Fig Public schools, 30.

Railroad mileage, 20. Railroads, 28, 29. Railfoads, 28, 29.

Rainfall, 16; average monthly at Salt Lake City and St. George (Fig. 21), 17; mean annual map (Fig. 10), 16; average at Salt Lake City and St. George (Fig. Relief man (Fig. 3), 10. Reservoirs, 20. Richfield, 38. Richmond, 36. Rivers, 12, 13.

Sagebrush, 17. Saliua, 26. Salt, 26, 36. Saltair, 16; (Fig. 17), 15. Salt Lake City, 14, 16, 19, 21, 26, Wool, 24.

Riverton, 35. Rocky Mountains, 7.

28, 30, 31, 33-35; city and county building (Fig. 63), 35; Federal building (Fig. 53), 20; Liberty Park (Fig. 62), 33; map of (Fig. 62), 34; rainfall at (Figs. 20 and 21), 16, 17; State university (Fig. 55), 30; Temple and tabernacle (Fig. 64), 35. Salt Lake Valley, 10. Salt piles, Great Salt Lake (Fig. 48), 27 Sandstone, 26 Sandstone, 25. Sandy, 25. 35. San Juan River, 13. San Rafael River, 13. Sau Rafael River, 13.
Santaquiu, 37.
Sevier River, 15.
Sevier Valley, 26.
Sheep, 23; cotswold, meriuo, 23.
Sheep raising, 23, 24; map (Fig. 36), 24; sheep ou range (Fig. 37), 24;

37), 24.
Size and Location, 7.
Smelting, 27; smelter (Fig. 46), 27.
Smithfield, 36.
Snake River, 13, 14. Snowville, 16. Soils, 13. Spanish Fork, 37.

Spring City, 38.
Springville, 37.
State institutions, 30. Statistical tables, 39-41; by counties, 39; population of cities, 39; growth and rank, 39; state and growth and rank, 30; state and country of birth, 30; production of minerals, 40; coal mined, 40; value of farm products, 40; farm statistics, 40; forest reserves, 40; elevations, 40; irrigation, 41; principal manufacturing

41: principal manufacturing cities, 41: leading industries, 41: items of wealth, 41. St. George, 16, 31, 38; rainfall at (Figs. 20 and 21), 16, 17. Sugar beets, 22; map (Fig. 34), 23; thinning beets (Fig. 33), 22. Sulphur, 26. Surface, 7-12

Surface, 7-12.

Temperature, 16; mean, map (Fig. 22), 17. Timber, 17 trees, 17. Timpanogos Peak (Fig. 7) 11.

Tokewanna Peak, 12. Tooele, 35.
Transportation and trade, 28, 29;
railroad cut-off (Fig. 51), 28;
railroad in Weber Canyon (Fig.

Tropical fruits, 22.

Uinta Mountains, 10, 11, 12, 15; glaciated area (Fig. 8), 12. University of Utah, 31 (Fig. 55).

Utah Hot Springs, 36. Utah Lake, 15; shore of (Fig. 18), Utah Valley, 38.

Vegetation, 17. Vernal, 38. Virgin River, 13.

Woods Cross, 36.

Wasatch Mountains, 7, 10, 11, 12, 14, 15, 24, 26, 33, 35, 37. Wasatch Plateau, 11. Wealth, 41. Weathering of rock (Fig. 10), 12. Weber Canyon, 26. Weber River, 15, 35; view of (Fig. Weber Valley, 15; railroad in (Fig. 52), 2 Wellsville, 36, West Jordan, 35.
Wheat, 22; map (Fig. 30), 21.
White River, 13.
Willard, 36; (Fig. 68), 37.
Wilson Peak, 11.





